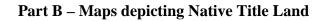
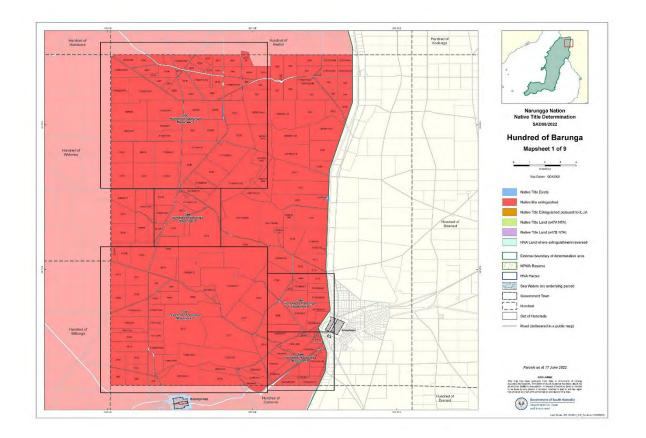
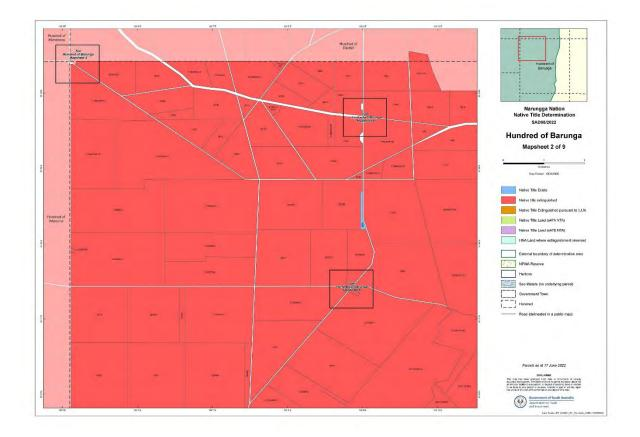
NNTR attachment: SCD2023/002 Schedule 2 - Part B, Maps depicting Native Title Land (Part 1 of 3) Page 1 of 99, A4, 14/03/2022

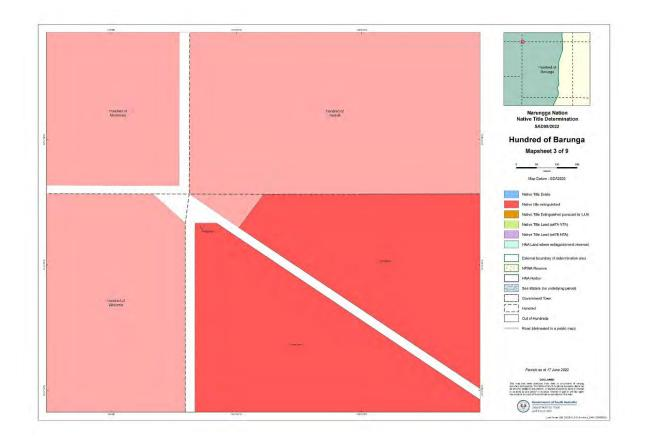
## **SCHEDULE 2 – MAPS**

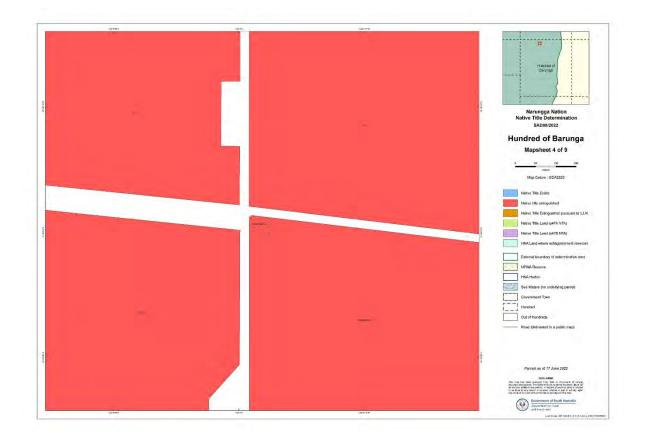


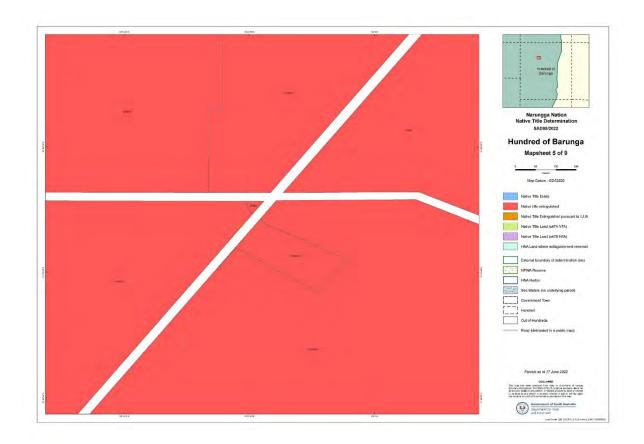


NNTR attachment: SCD2023/002 Schedule 2 - Part B, Maps depicting Native Title Land (Part 1 of 3) Page 2 of 99, A4, 14/03/2022

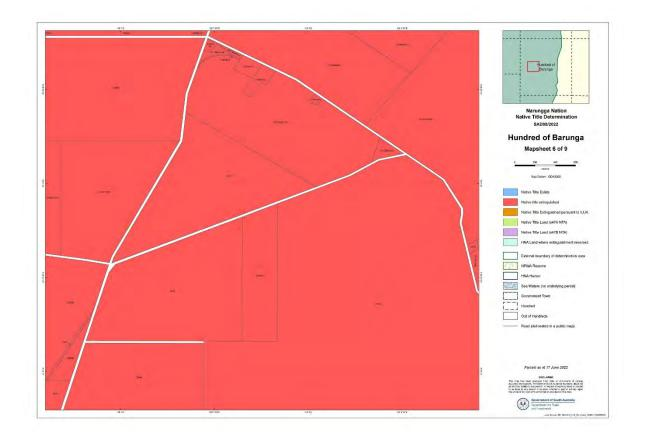


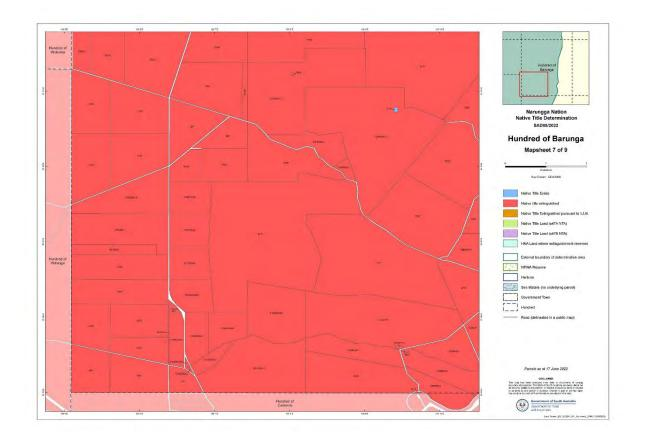






NNTR attachment: SCD2023/002 Schedule 2 - Part B, Maps depicting Native Title Land (Part 1 of 3) Page 4 of 99, A4, 14/03/2022

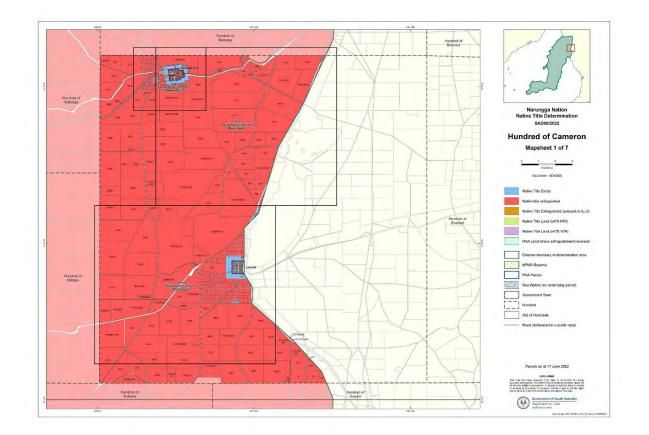


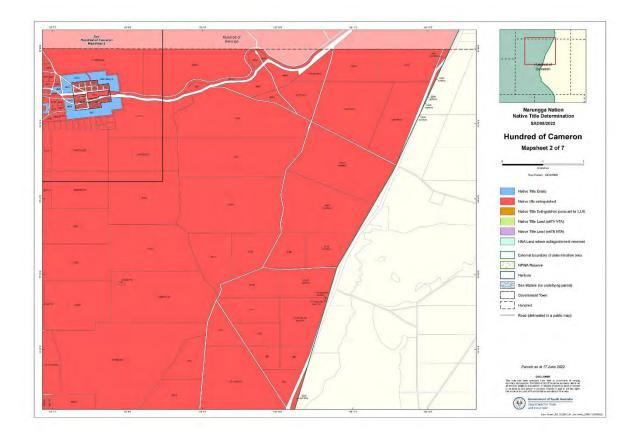


NNTR attachment: SCD2023/002 Schedule 2 - Part B, Maps depicting Native Title Land (Part 1 of 3) Page 5 of 99, A4, 14/03/2022

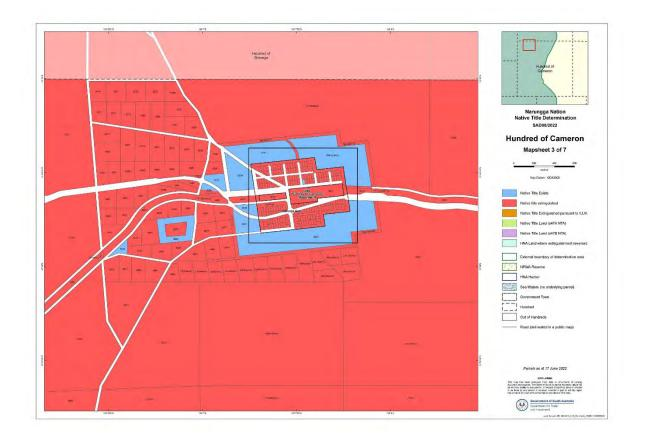


Covernment of South Australia Decarment for Role and Investment NNTR attachment: SCD2023/002 Schedule 2 - Part B, Maps depicting Native Title Land (Part 1 of 3) Page 6 of 99, A4, 14/03/2022



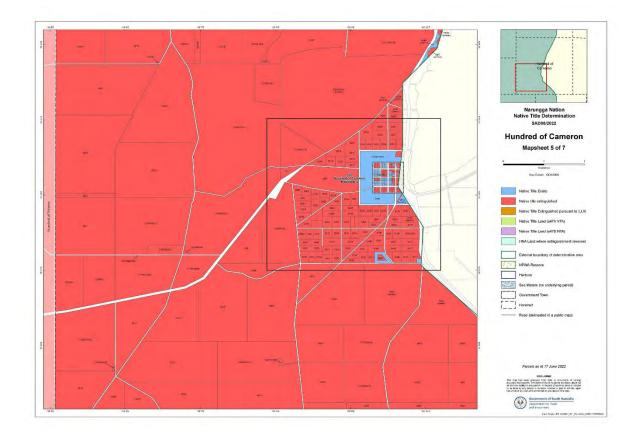


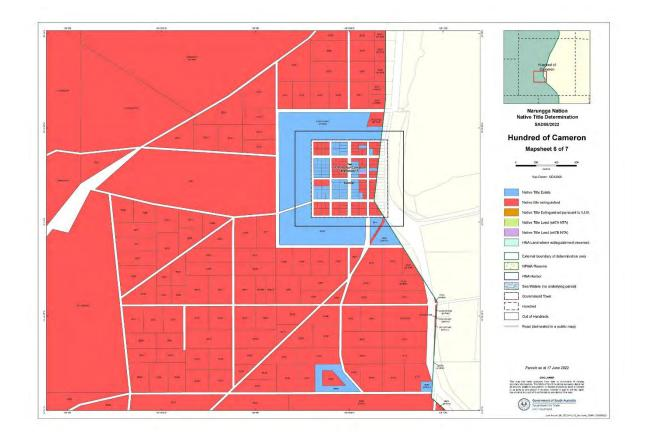
NNTR attachment: SCD2023/002 Schedule 2 - Part B, Maps depicting Native Title Land (Part 1 of 3) Page 7 of 99, A4, 14/03/2022



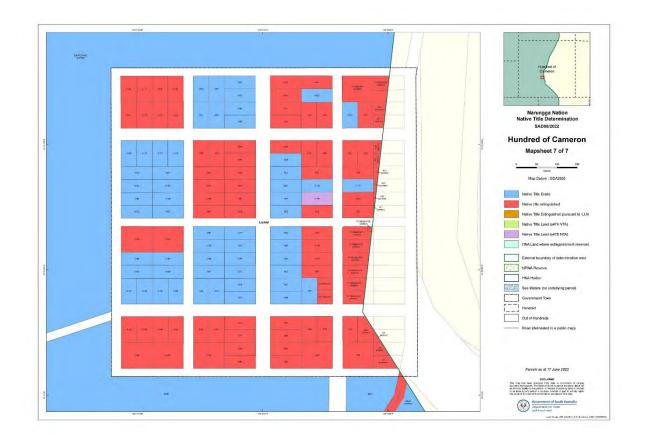


NNTR attachment: SCD2023/002 Schedule 2 - Part B, Maps depicting Native Title Land (Part 1 of 3) Page 8 of 99, A4, 14/03/2022

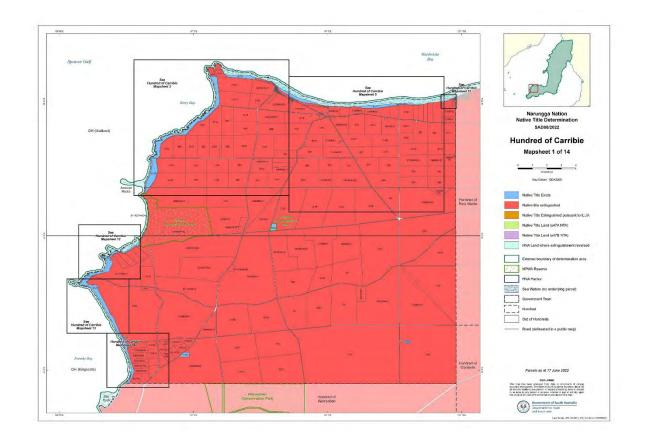


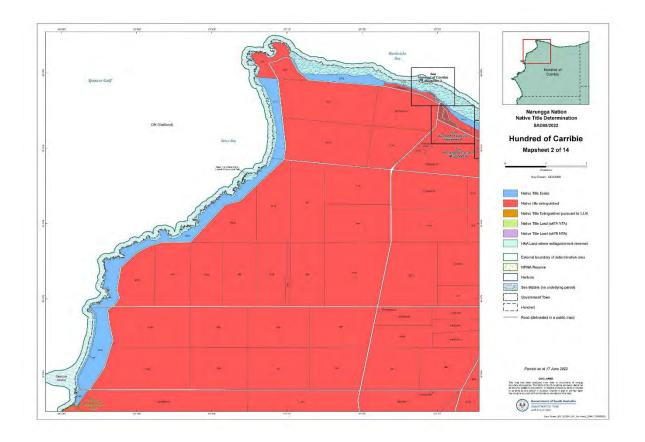


NNTR attachment: SCD2023/002 Schedule 2 - Part B, Maps depicting Native Title Land (Part 1 of 3) Page 9 of 99, A4, 14/03/2022

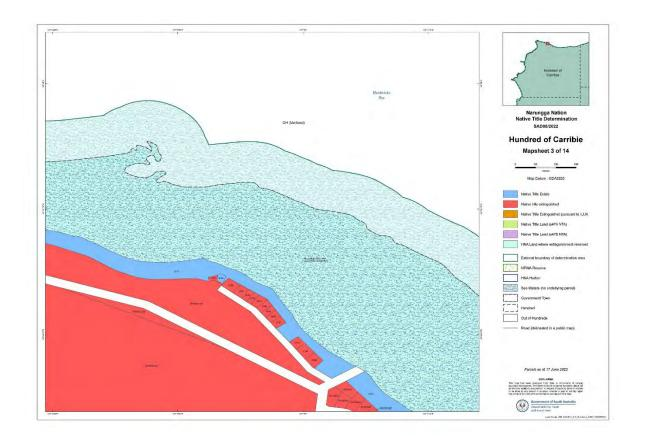


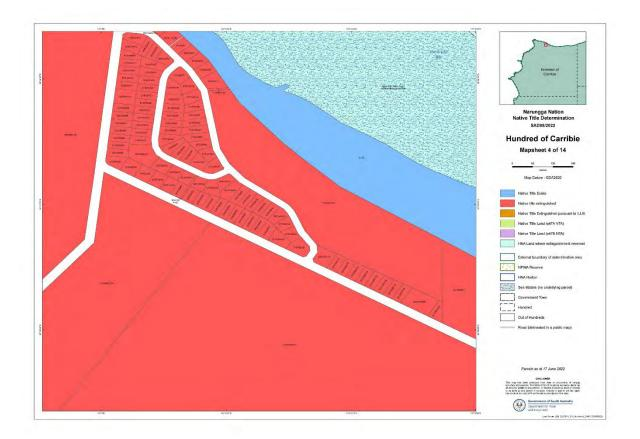
## NNTR attachment: SCD2023/002 Schedule 2 - Part B, Maps depicting Native Title Land (Part 1 of 3) Page 10 of 99, A4, 14/03/2022



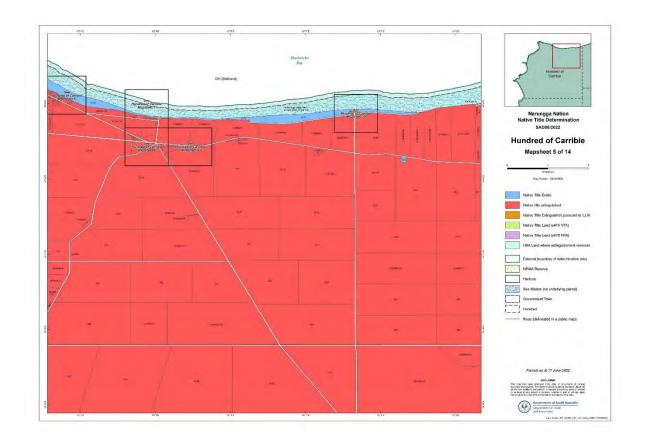


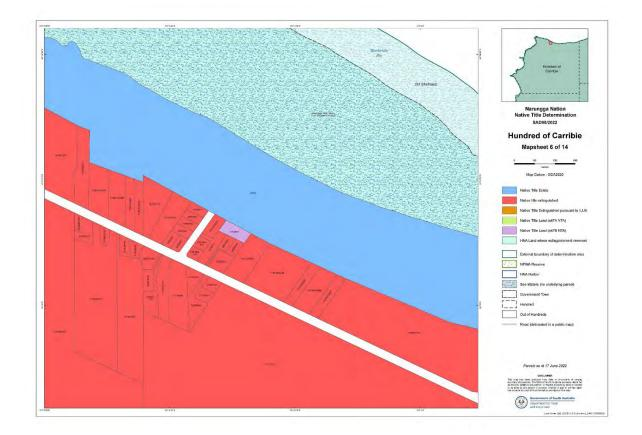
NNTR attachment: SCD2023/002 Schedule 2 - Part B, Maps depicting Native Title Land (Part 1 of 3) Page 11 of 99, A4, 14/03/2022



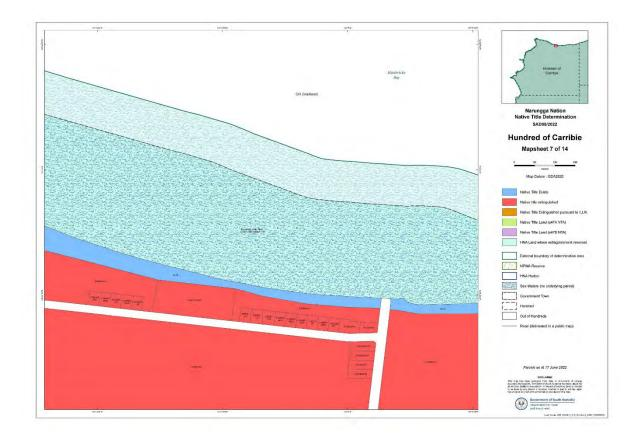


## NNTR attachment: SCD2023/002 Schedule 2 - Part B, Maps depicting Native Title Land (Part 1 of 3) Page 12 of 99, A4, 14/03/2022



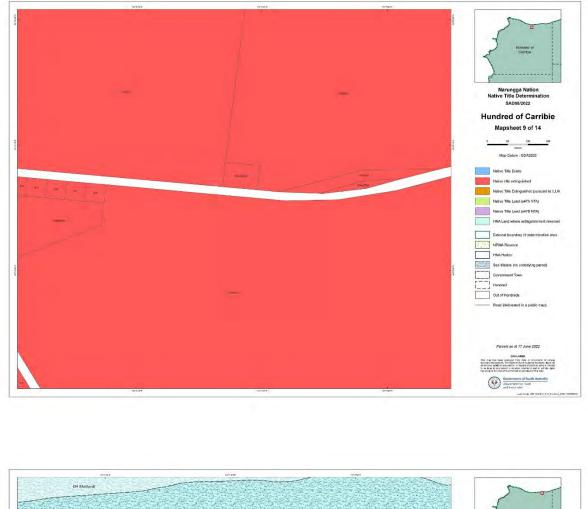


NNTR attachment: SCD2023/002 Schedule 2 - Part B, Maps depicting Native Title Land (Part 1 of 3) Page 13 of 99, A4, 14/03/2022



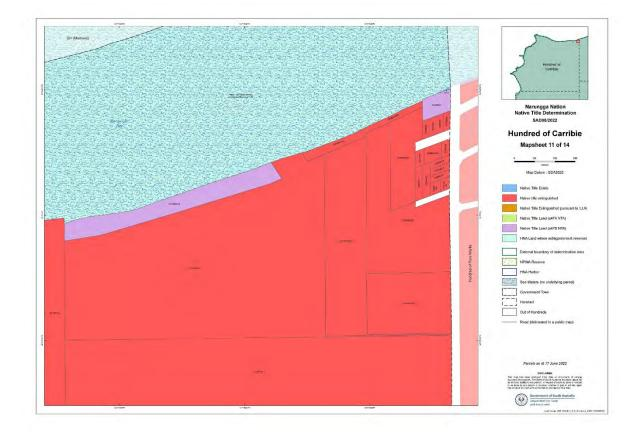


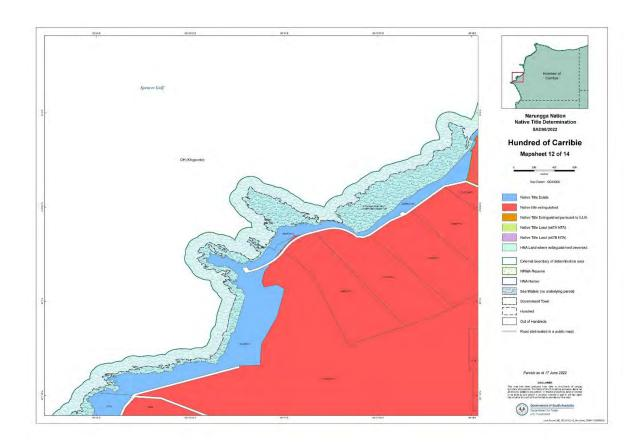
NNTR attachment: SCD2023/002 Schedule 2 - Part B, Maps depicting Native Title Land (Part 1 of 3) Page 14 of 99, A4, 14/03/2022



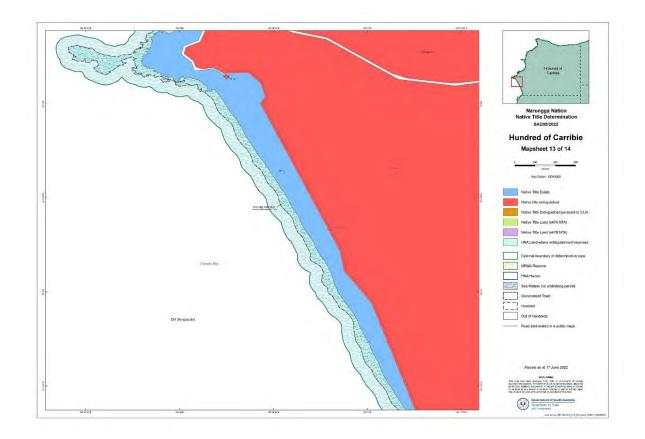


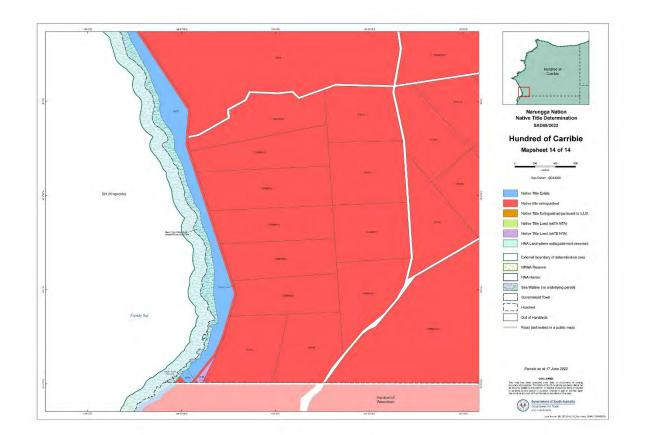
NNTR attachment: SCD2023/002 Schedule 2 - Part B, Maps depicting Native Title Land (Part 1 of 3) Page 15 of 99, A4, 14/03/2022



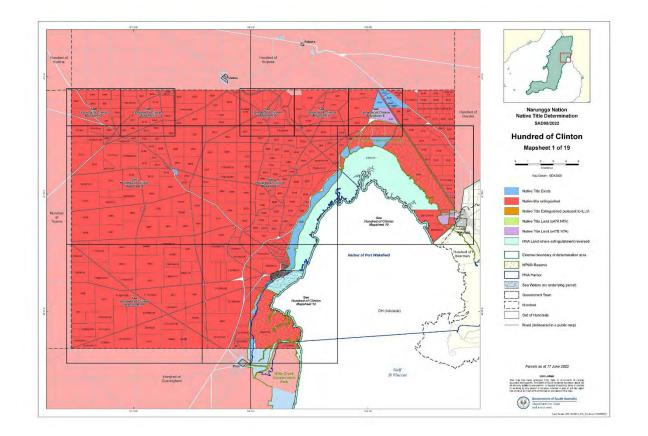


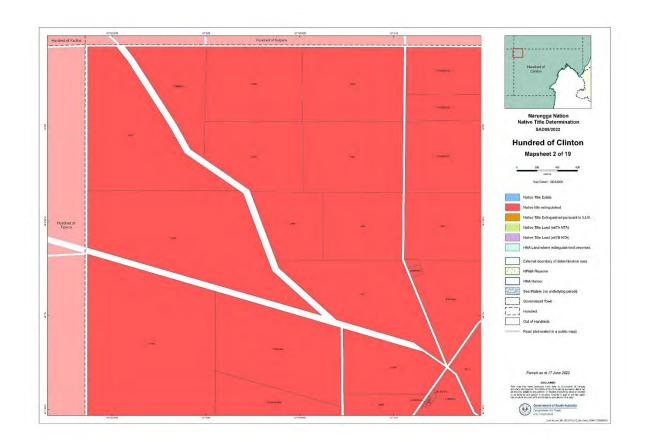
NNTR attachment: SCD2023/002 Schedule 2 - Part B, Maps depicting Native Title Land (Part 1 of 3) Page 16 of 99, A4, 14/03/2022



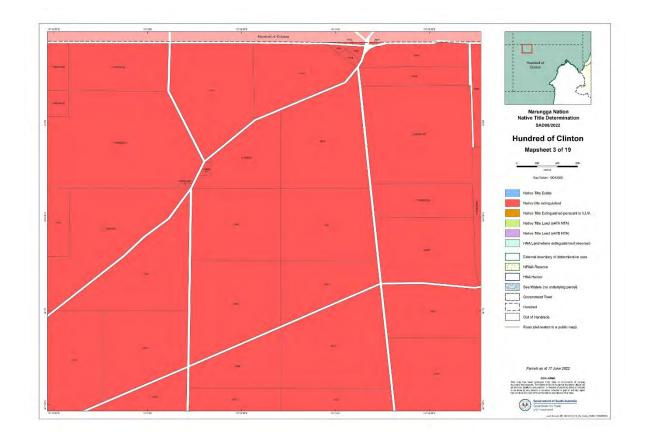


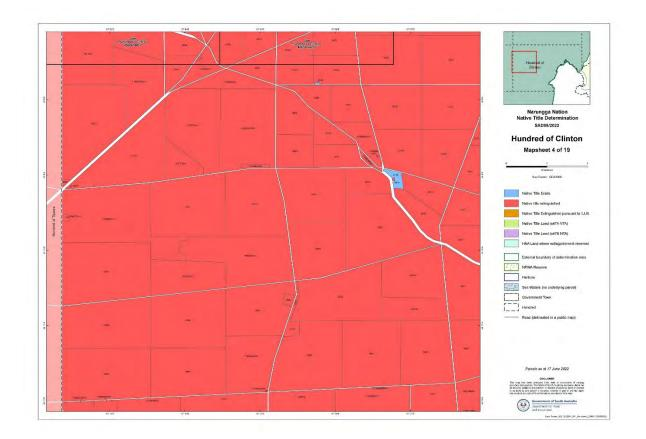
NNTR attachment: SCD2023/002 Schedule 2 - Part B, Maps depicting Native Title Land (Part 1 of 3) Page 17 of 99, A4, 14/03/2022



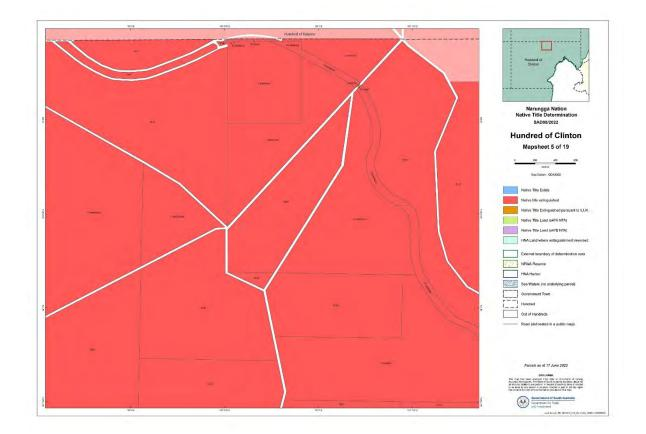


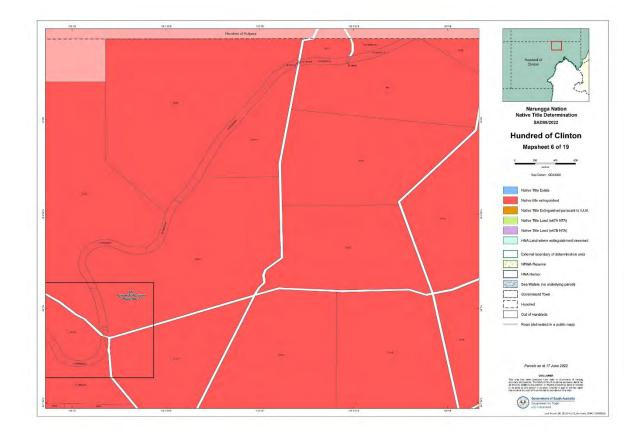
NNTR attachment: SCD2023/002 Schedule 2 - Part B, Maps depicting Native Title Land (Part 1 of 3) Page 18 of 99, A4, 14/03/2022





NNTR attachment: SCD2023/002 Schedule 2 - Part B, Maps depicting Native Title Land (Part 1 of 3) Page 19 of 99, A4, 14/03/2022



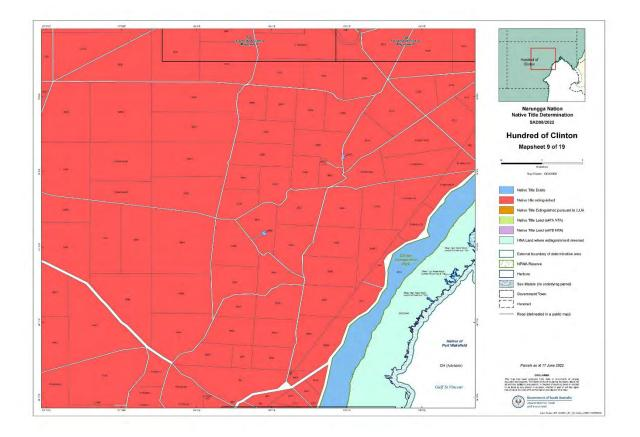


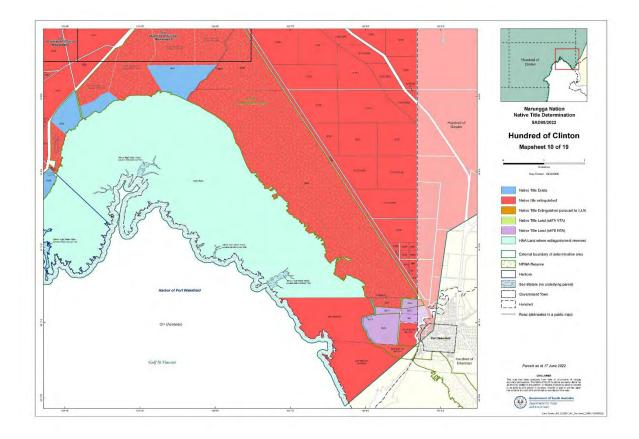
NNTR attachment: SCD2023/002 Schedule 2 - Part B, Maps depicting Native Title Land (Part 1 of 3) Page 20 of 99, A4, 14/03/2022



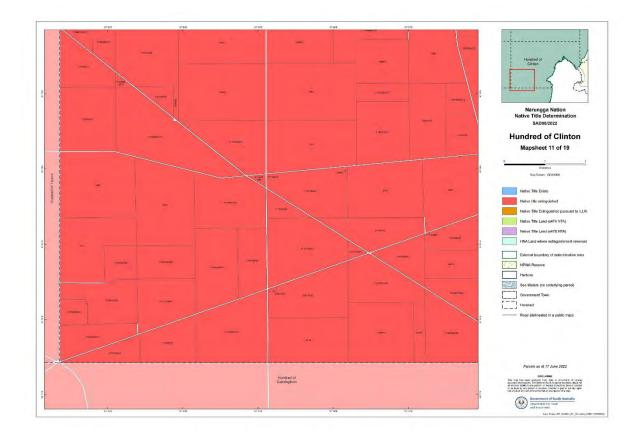


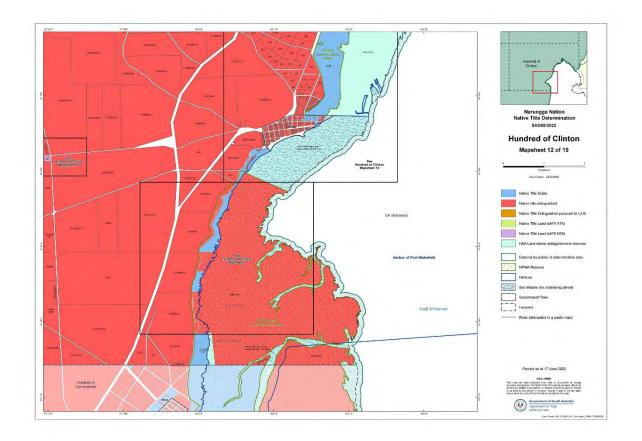
NNTR attachment: SCD2023/002 Schedule 2 - Part B, Maps depicting Native Title Land (Part 1 of 3) Page 21 of 99, A4, 14/03/2022





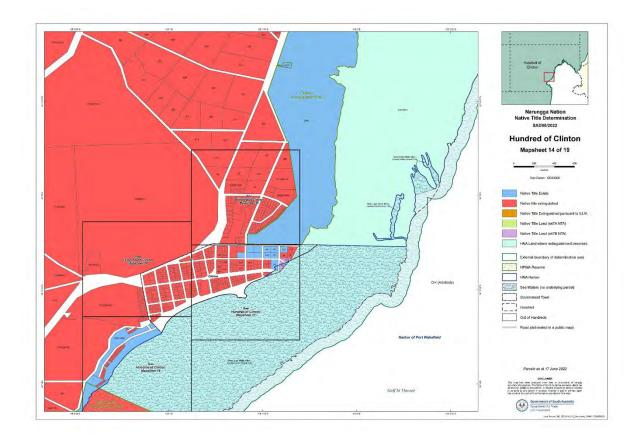
NNTR attachment: SCD2023/002 Schedule 2 - Part B, Maps depicting Native Title Land (Part 1 of 3) Page 22 of 99, A4, 14/03/2022



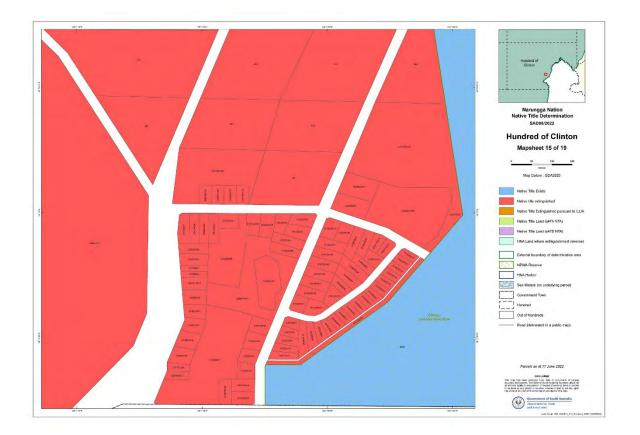


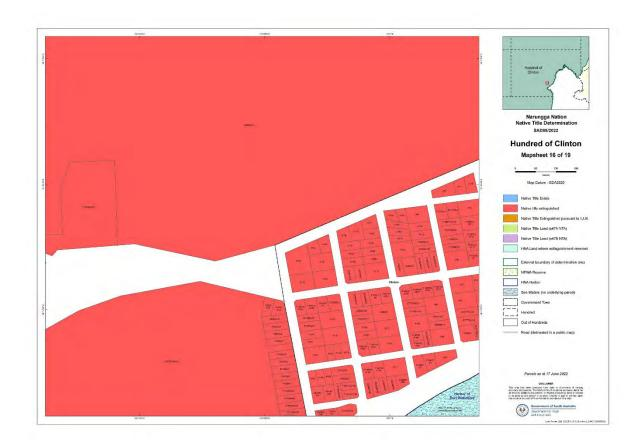
NNTR attachment: SCD2023/002 Schedule 2 - Part B, Maps depicting Native Title Land (Part 1 of 3) Page 23 of 99, A4, 14/03/2022



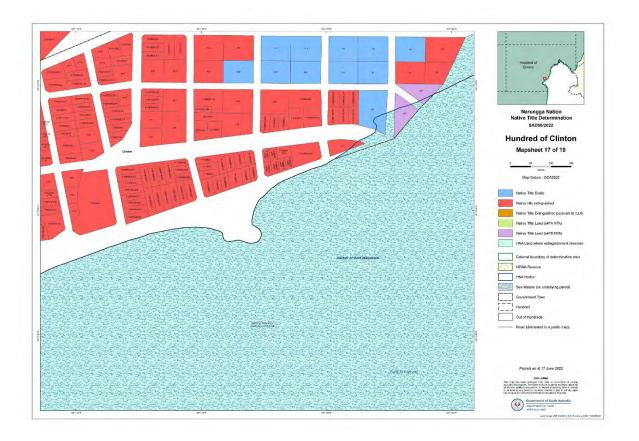


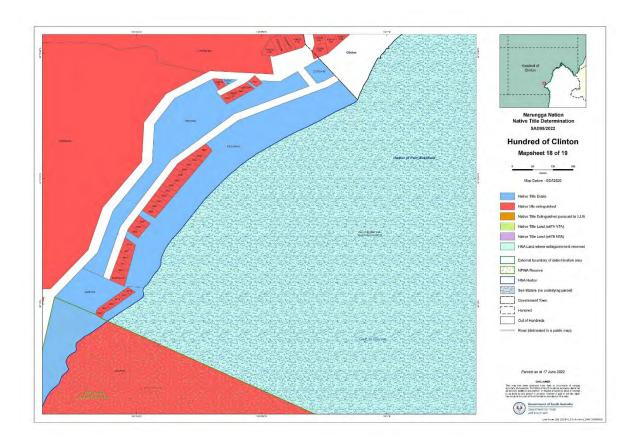
NNTR attachment: SCD2023/002 Schedule 2 - Part B, Maps depicting Native Title Land (Part 1 of 3) Page 24 of 99, A4, 14/03/2022



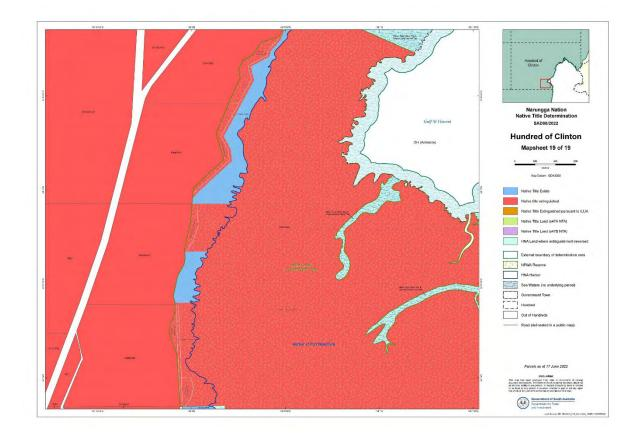


## NNTR attachment: SCD2023/002 Schedule 2 - Part B, Maps depicting Native Title Land (Part 1 of 3) Page 25 of 99, A4, 14/03/2022

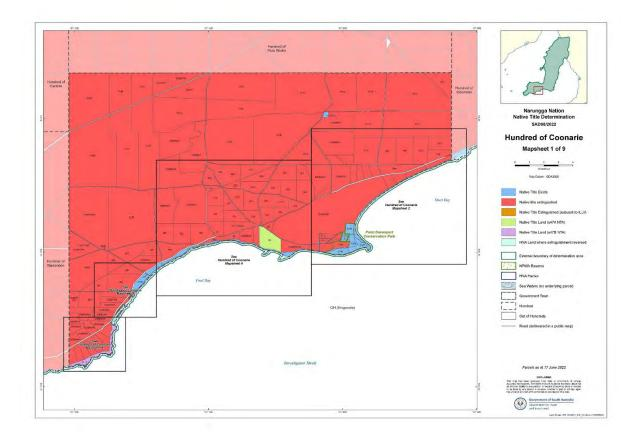


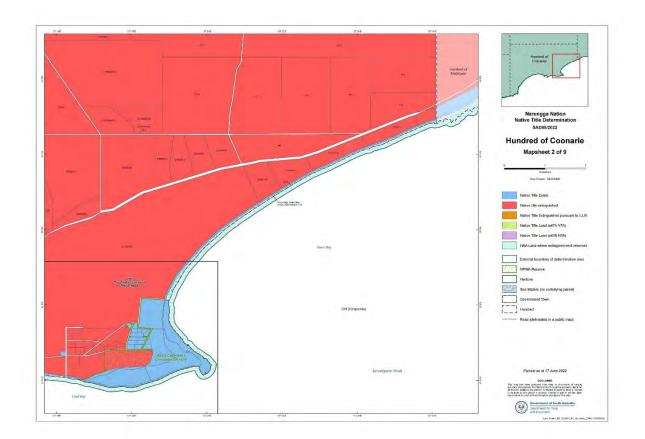


NNTR attachment: SCD2023/002 Schedule 2 - Part B, Maps depicting Native Title Land (Part 1 of 3) Page 26 of 99, A4, 14/03/2022

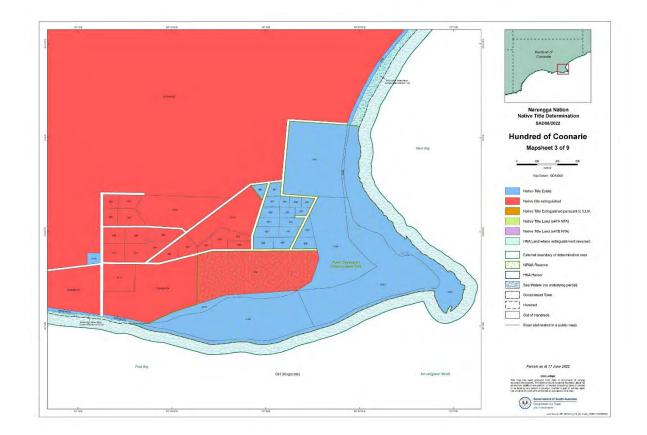


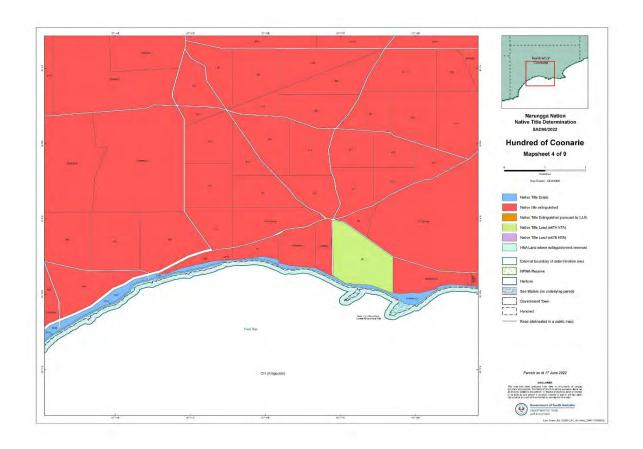
NNTR attachment: SCD2023/002 Schedule 2 - Part B, Maps depicting Native Title Land (Part 1 of 3) Page 27 of 99, A4, 14/03/2022



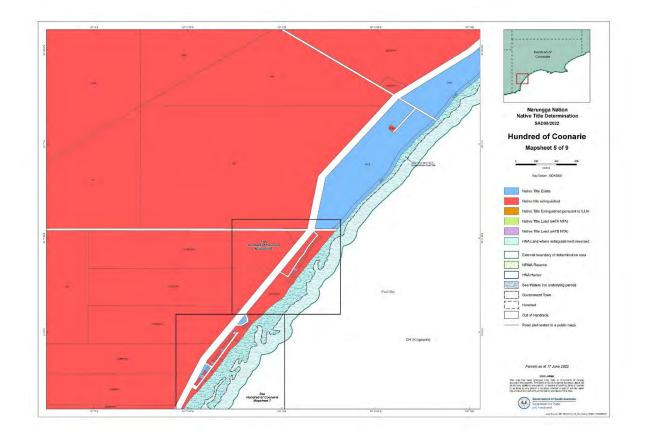


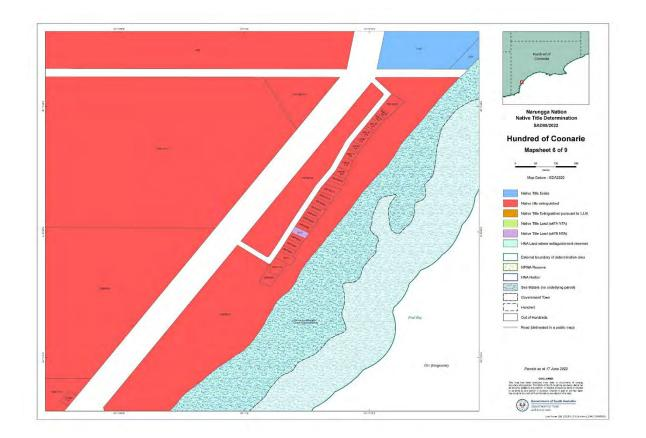
NNTR attachment: SCD2023/002 Schedule 2 - Part B, Maps depicting Native Title Land (Part 1 of 3) Page 28 of 99, A4, 14/03/2022



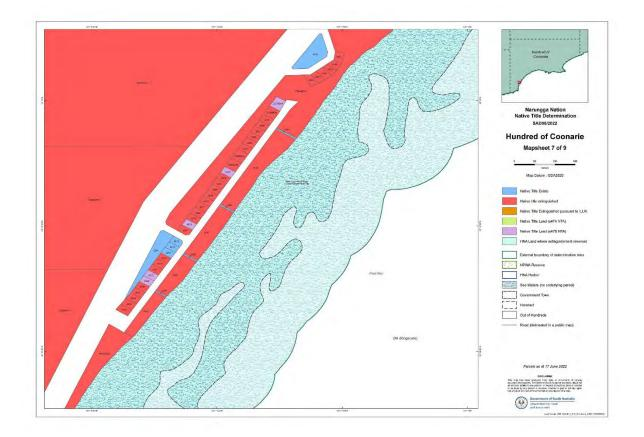


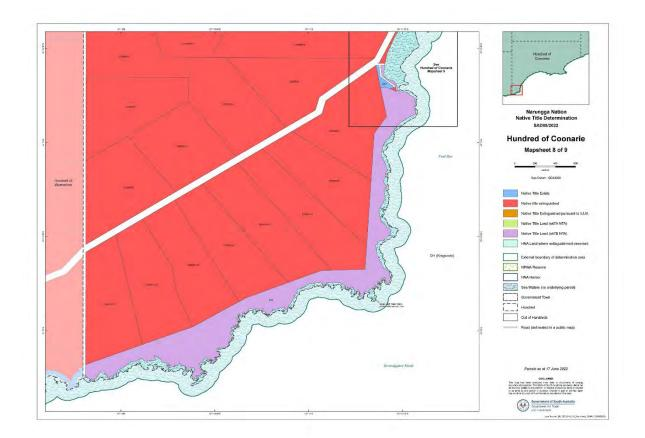
NNTR attachment: SCD2023/002 Schedule 2 - Part B, Maps depicting Native Title Land (Part 1 of 3) Page 29 of 99, A4, 14/03/2022



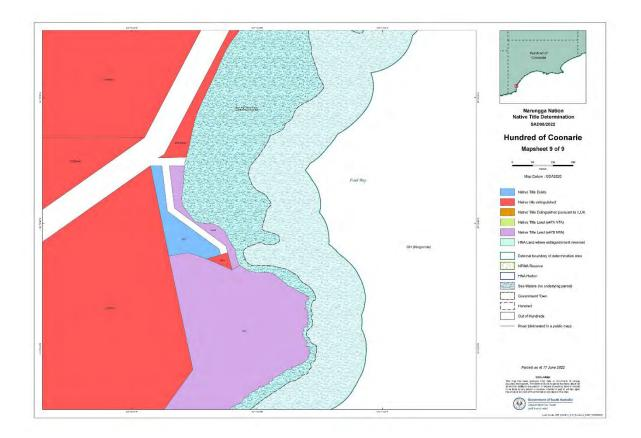


NNTR attachment: SCD2023/002 Schedule 2 - Part B, Maps depicting Native Title Land (Part 1 of 3) Page 30 of 99, A4, 14/03/2022

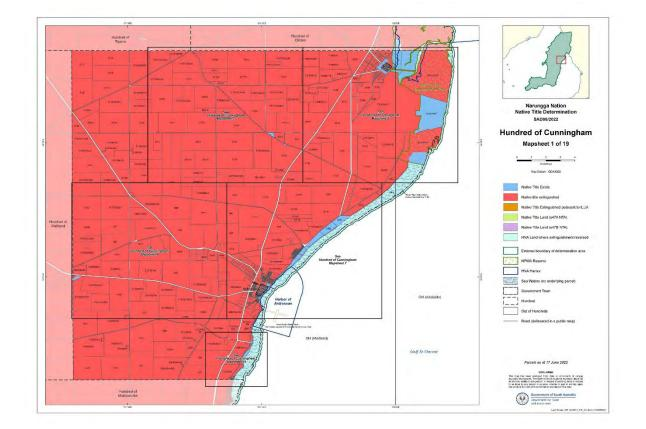




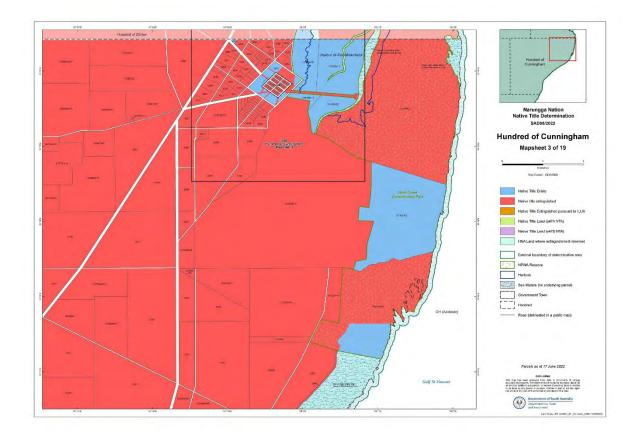
NNTR attachment: SCD2023/002 Schedule 2 - Part B, Maps depicting Native Title Land (Part 1 of 3) Page 31 of 99, A4, 14/03/2022

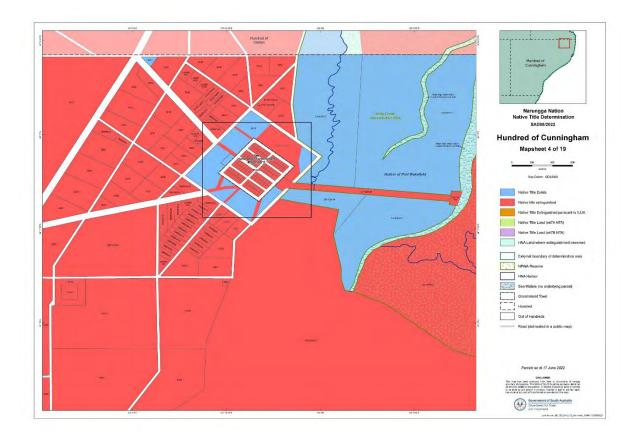


NNTR attachment: SCD2023/002 Schedule 2 - Part B, Maps depicting Native Title Land (Part 1 of 3) Page 32 of 99, A4, 14/03/2022

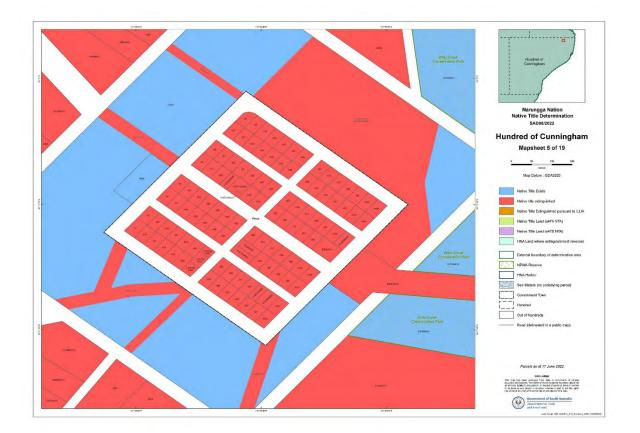


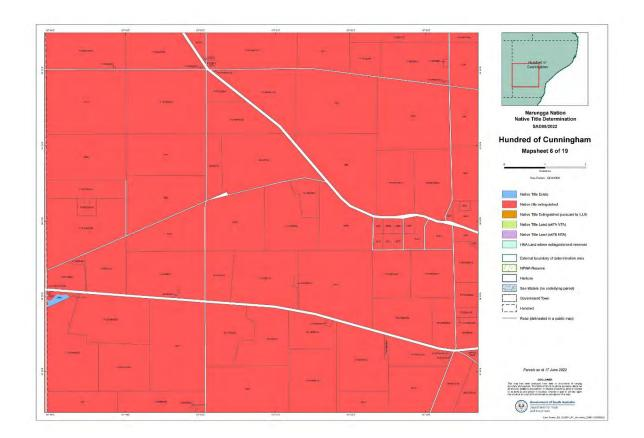




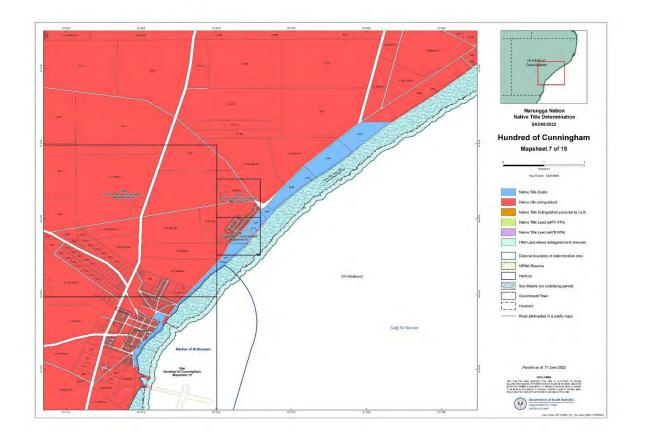


NNTR attachment: SCD2023/002 Schedule 2 - Part B, Maps depicting Native Title Land (Part 1 of 3) Page 34 of 99, A4, 14/03/2022





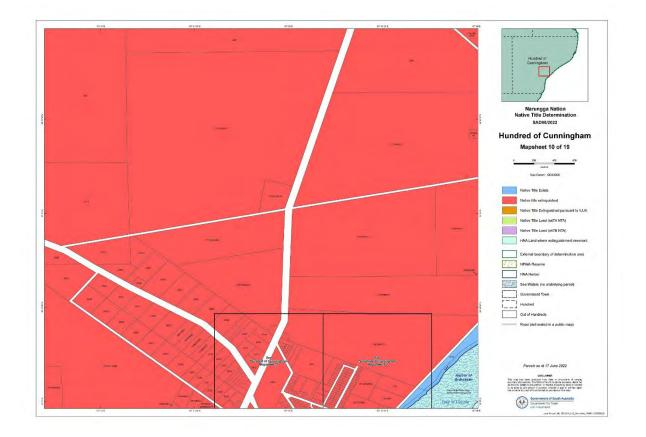
NNTR attachment: SCD2023/002 Schedule 2 - Part B, Maps depicting Native Title Land (Part 1 of 3) Page 35 of 99, A4, 14/03/2022





NNTR attachment: SCD2023/002 Schedule 2 - Part B, Maps depicting Native Title Land (Part 1 of 3) Page 36 of 99, A4, 14/03/2022



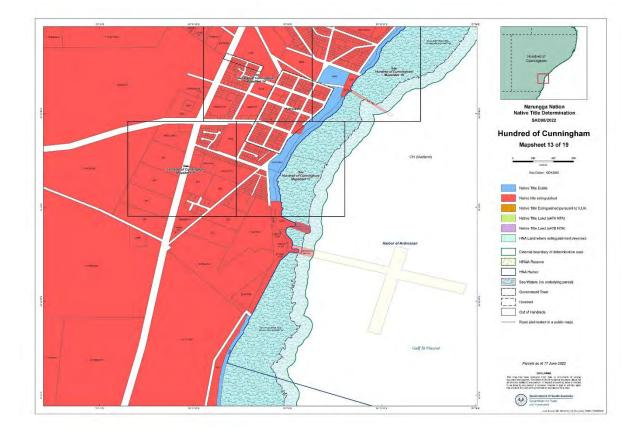


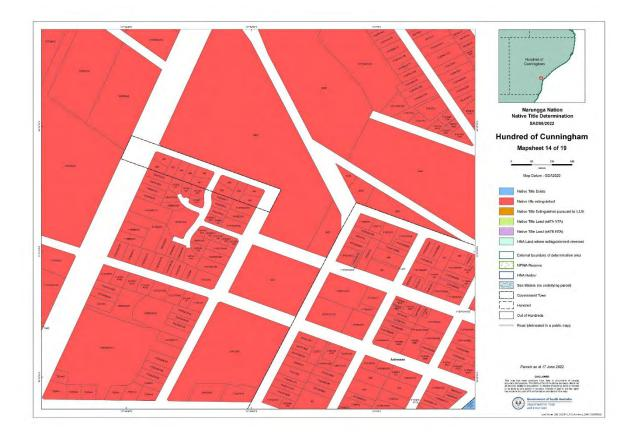
NNTR attachment: SCD2023/002 Schedule 2 - Part B, Maps depicting Native Title Land (Part 1 of 3) Page 37 of 99, A4, 14/03/2022



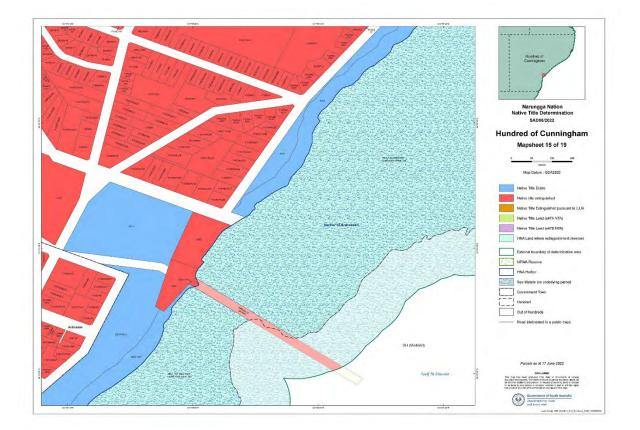


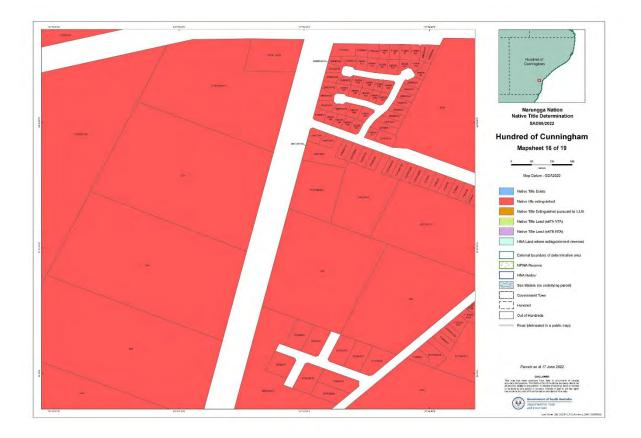
NNTR attachment: SCD2023/002 Schedule 2 - Part B, Maps depicting Native Title Land (Part 1 of 3) Page 38 of 99, A4, 14/03/2022



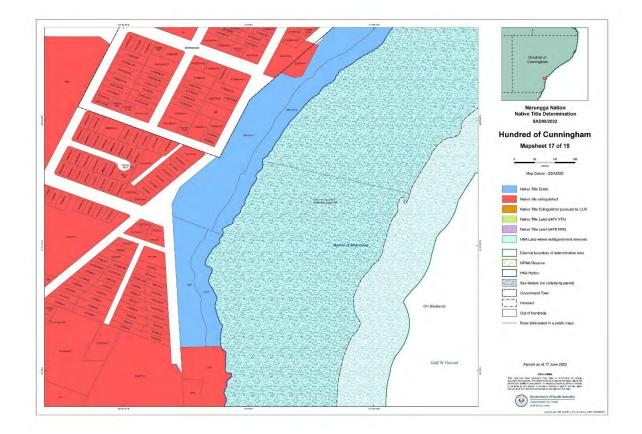


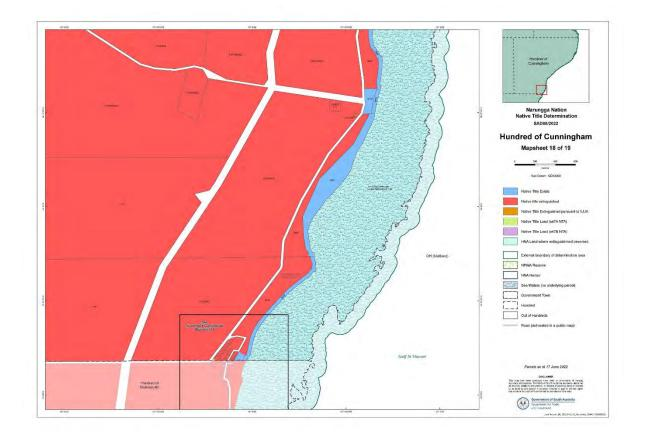
NNTR attachment: SCD2023/002 Schedule 2 - Part B, Maps depicting Native Title Land (Part 1 of 3) Page 39 of 99, A4, 14/03/2022





NNTR attachment: SCD2023/002 Schedule 2 - Part B, Maps depicting Native Title Land (Part 1 of 3) Page 40 of 99, A4, 14/03/2022

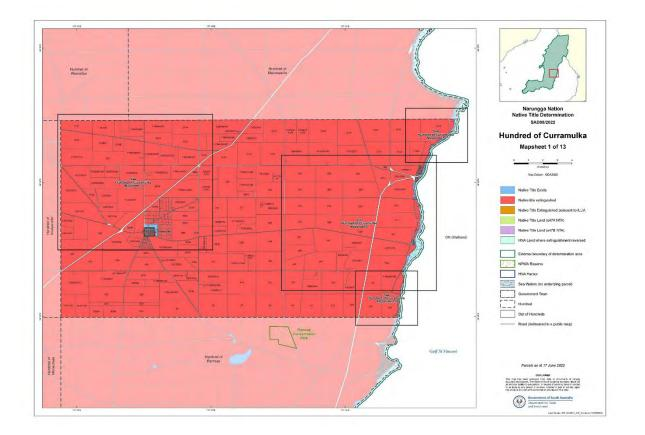




NNTR attachment: SCD2023/002 Schedule 2 - Part B, Maps depicting Native Title Land (Part 1 of 3) Page 41 of 99, A4, 14/03/2022

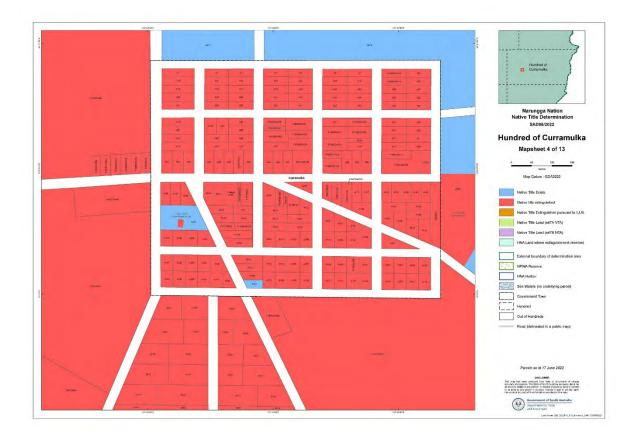


NNTR attachment: SCD2023/002 Schedule 2 - Part B, Maps depicting Native Title Land (Part 1 of 3) Page 42 of 99, A4, 14/03/2022

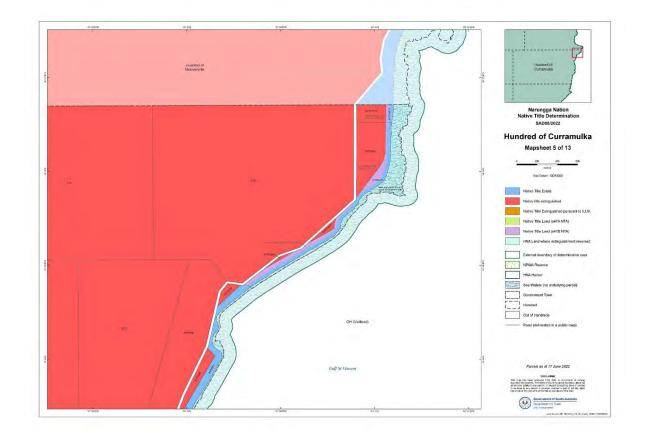


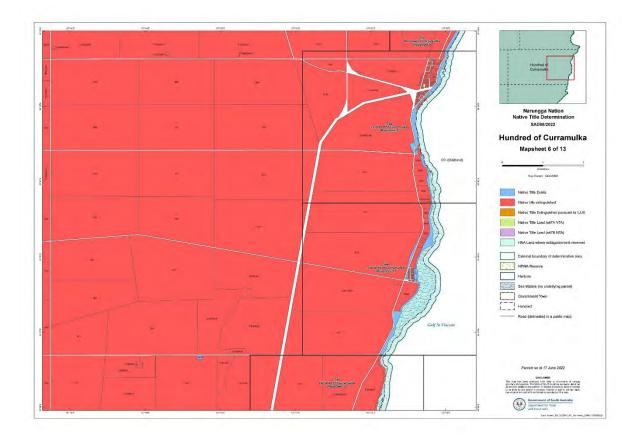




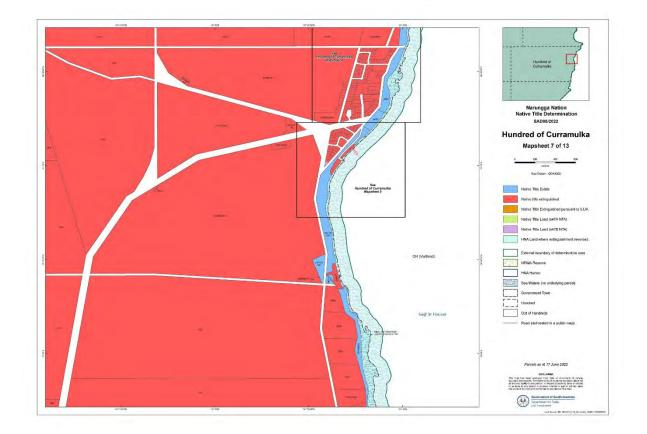


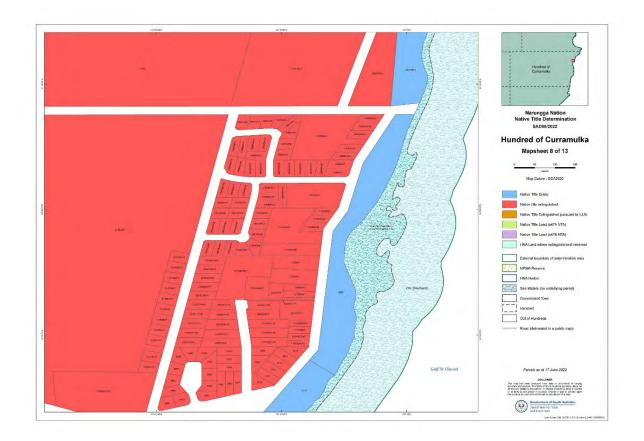
NNTR attachment: SCD2023/002 Schedule 2 - Part B, Maps depicting Native Title Land (Part 1 of 3) Page 44 of 99, A4, 14/03/2022



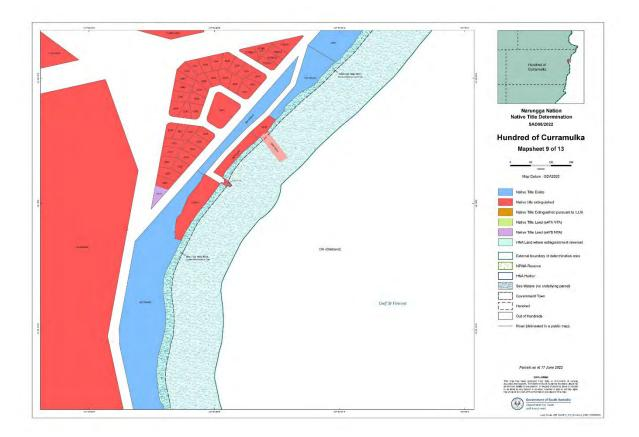


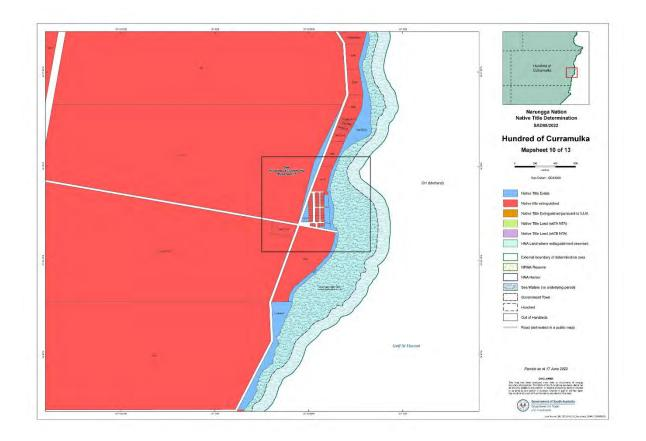
NNTR attachment: SCD2023/002 Schedule 2 - Part B, Maps depicting Native Title Land (Part 1 of 3) Page 45 of 99, A4, 14/03/2022



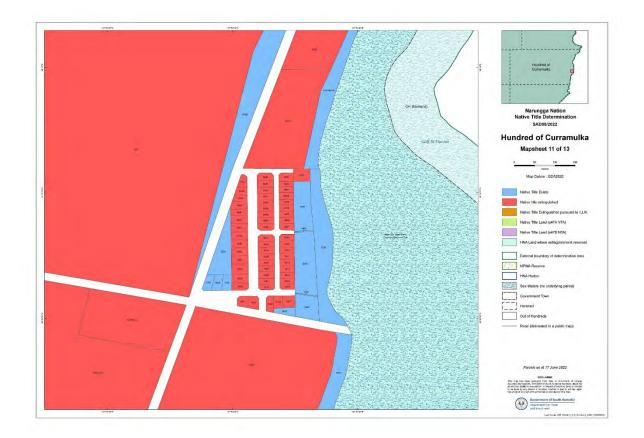


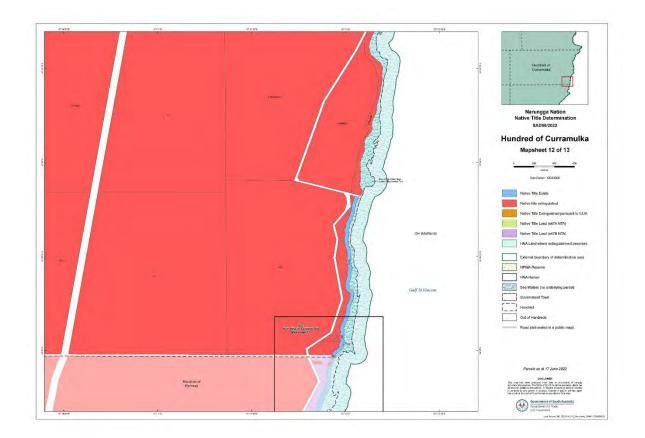
NNTR attachment: SCD2023/002 Schedule 2 - Part B, Maps depicting Native Title Land (Part 1 of 3) Page 46 of 99, A4, 14/03/2022



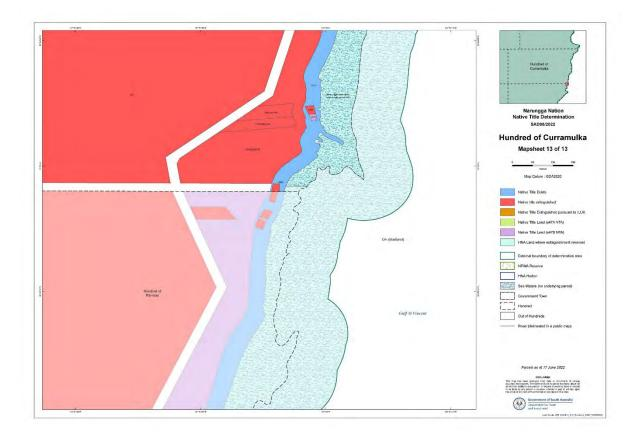


NNTR attachment: SCD2023/002 Schedule 2 - Part B, Maps depicting Native Title Land (Part 1 of 3) Page 47 of 99, A4, 14/03/2022

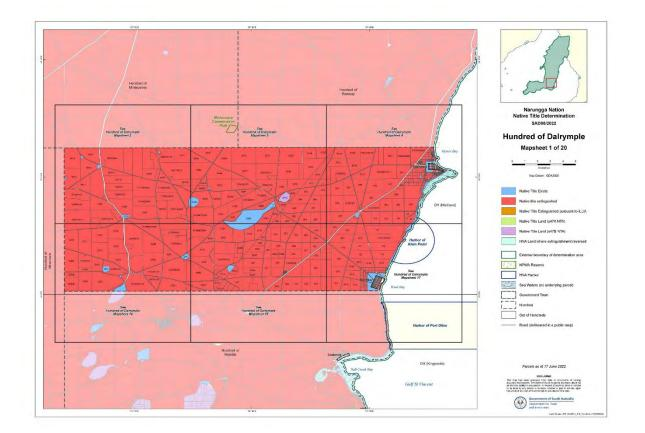


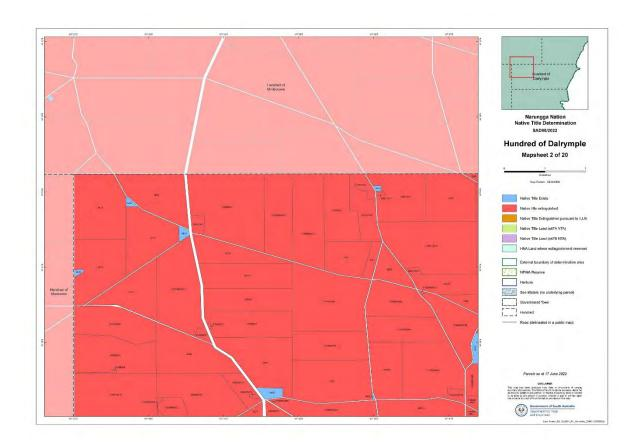


NNTR attachment: SCD2023/002 Schedule 2 - Part B, Maps depicting Native Title Land (Part 1 of 3) Page 48 of 99, A4, 14/03/2022

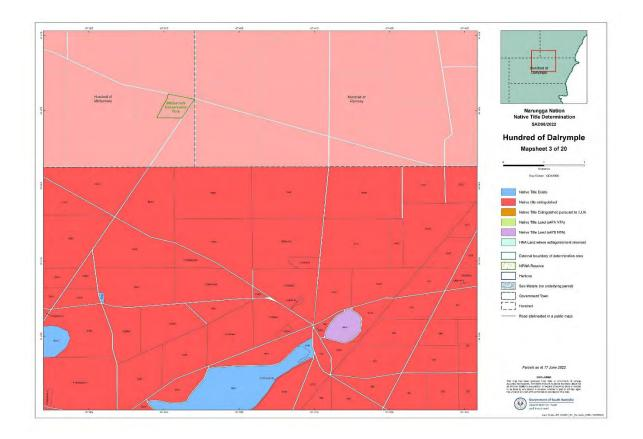


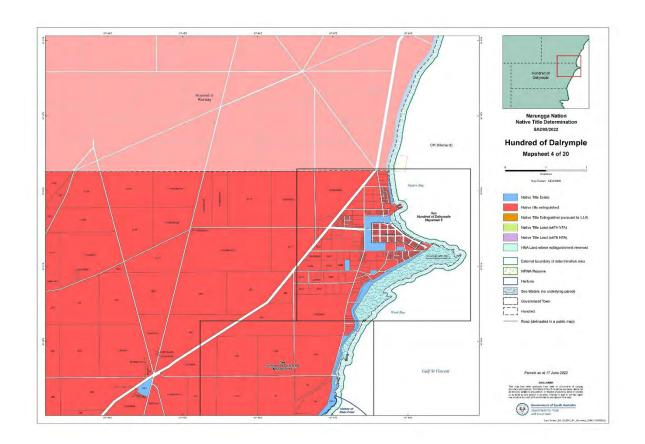
NNTR attachment: SCD2023/002 Schedule 2 - Part B, Maps depicting Native Title Land (Part 1 of 3) Page 49 of 99, A4, 14/03/2022



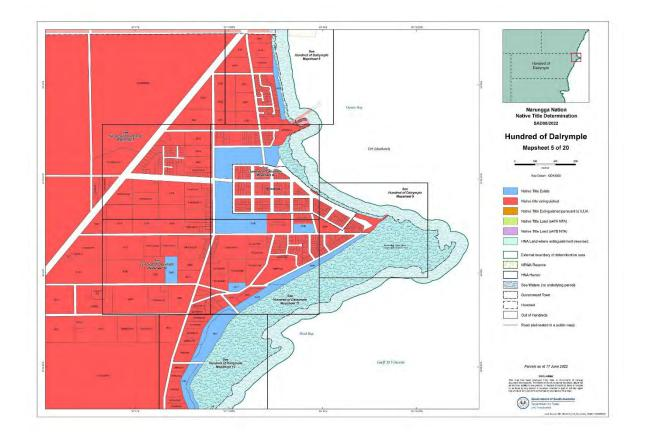


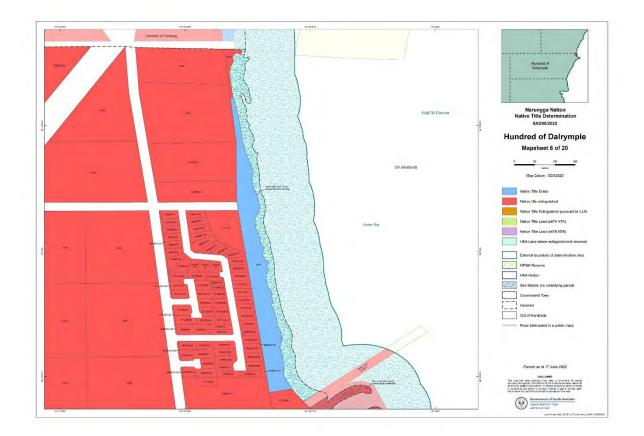
NNTR attachment: SCD2023/002 Schedule 2 - Part B, Maps depicting Native Title Land (Part 1 of 3) Page 50 of 99, A4, 14/03/2022



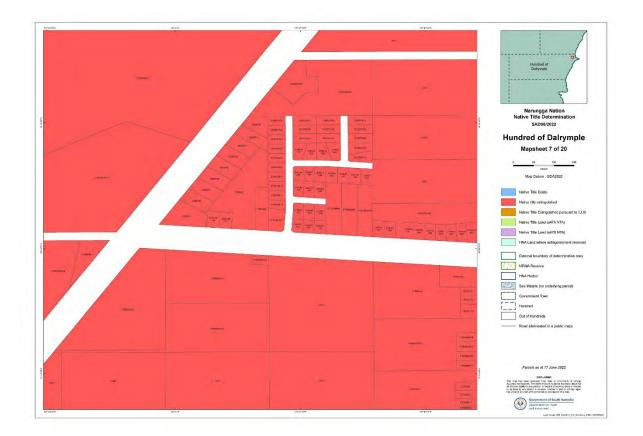


NNTR attachment: SCD2023/002 Schedule 2 - Part B, Maps depicting Native Title Land (Part 1 of 3) Page 51 of 99, A4, 14/03/2022





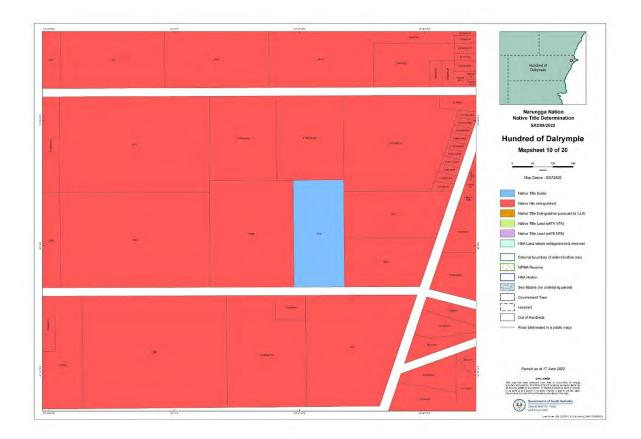
NNTR attachment: SCD2023/002 Schedule 2 - Part B, Maps depicting Native Title Land (Part 1 of 3) Page 52 of 99, A4, 14/03/2022





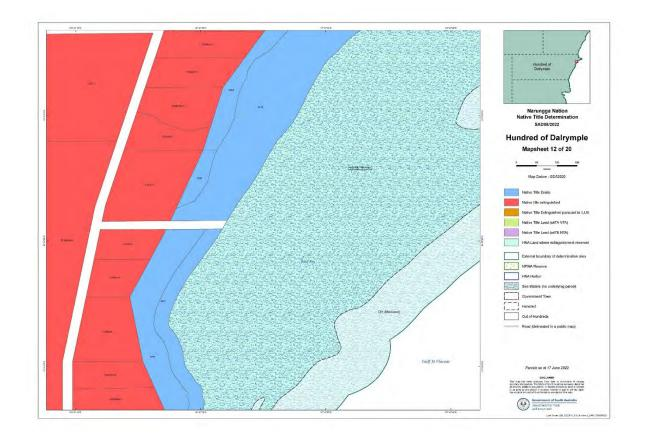
NNTR attachment: SCD2023/002 Schedule 2 - Part B, Maps depicting Native Title Land (Part 1 of 3) Page 53 of 99, A4, 14/03/2022



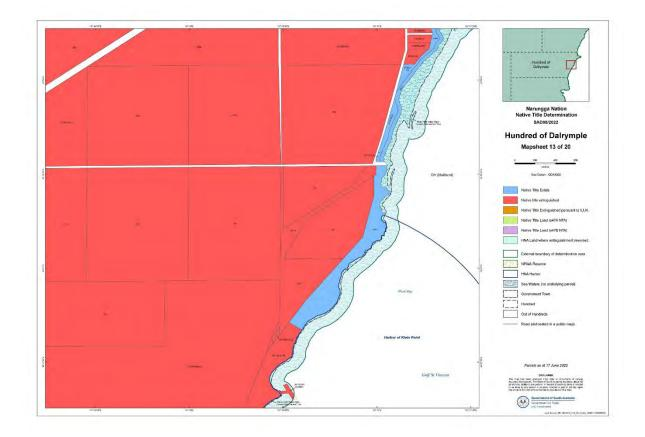


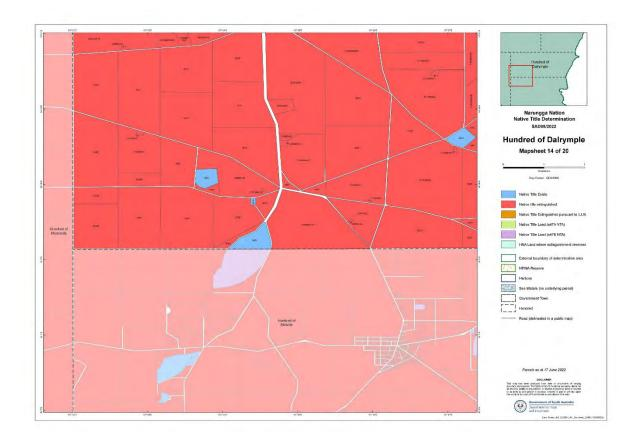
NNTR attachment: SCD2023/002 Schedule 2 - Part B, Maps depicting Native Title Land (Part 1 of 3) Page 54 of 99, A4, 14/03/2022



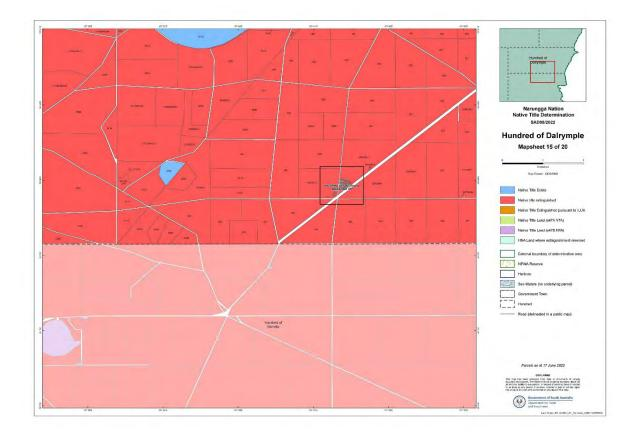


NNTR attachment: SCD2023/002 Schedule 2 - Part B, Maps depicting Native Title Land (Part 1 of 3) Page 55 of 99, A4, 14/03/2022



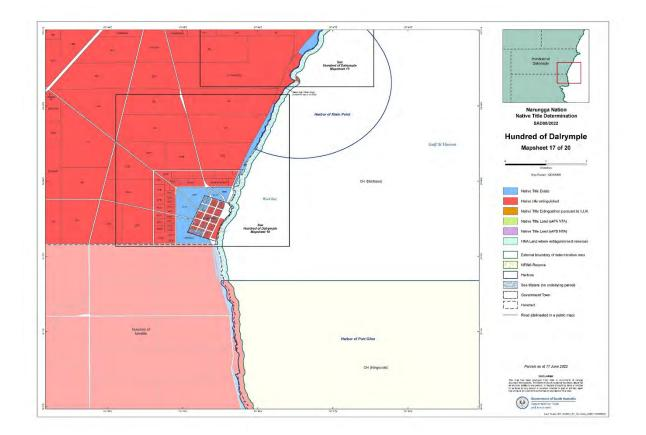


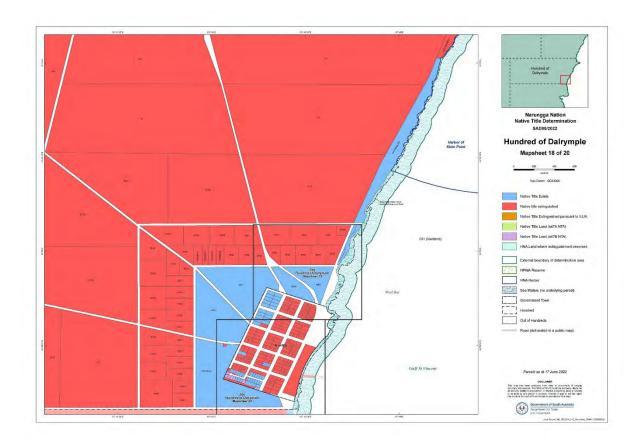
NNTR attachment: SCD2023/002 Schedule 2 - Part B, Maps depicting Native Title Land (Part 1 of 3) Page 56 of 99, A4, 14/03/2022



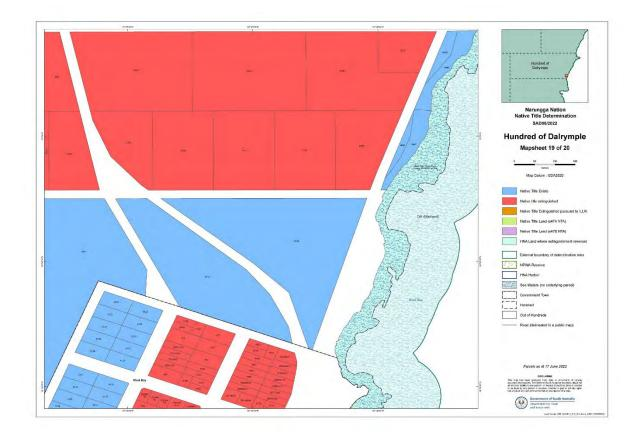


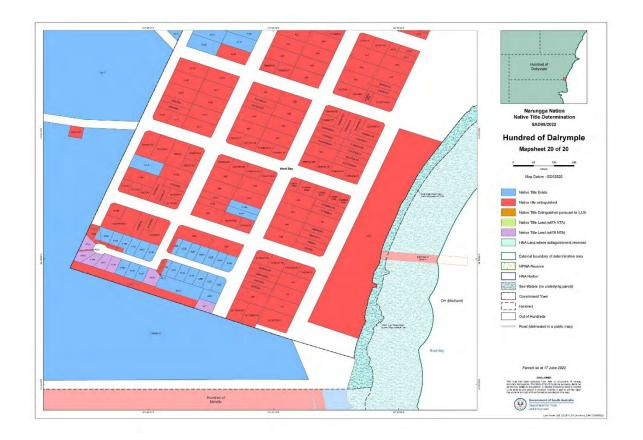
NNTR attachment: SCD2023/002 Schedule 2 - Part B, Maps depicting Native Title Land (Part 1 of 3) Page 57 of 99, A4, 14/03/2022

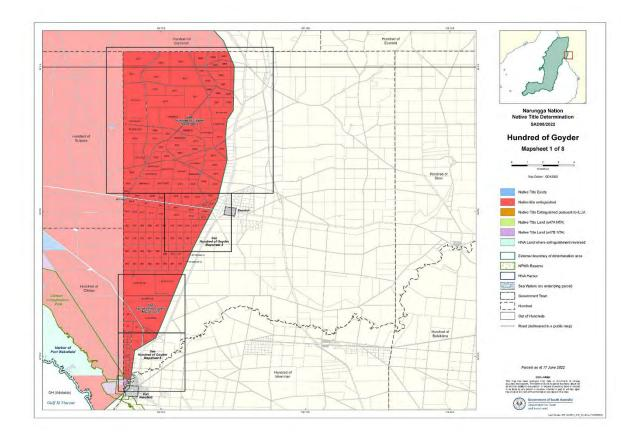


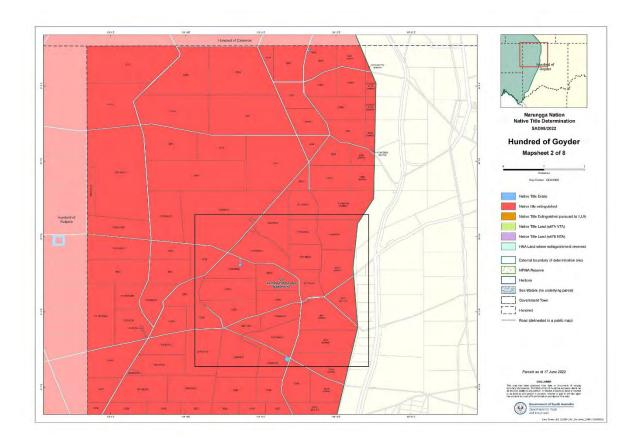


NNTR attachment: SCD2023/002 Schedule 2 - Part B, Maps depicting Native Title Land (Part 1 of 3) Page 58 of 99, A4, 14/03/2022

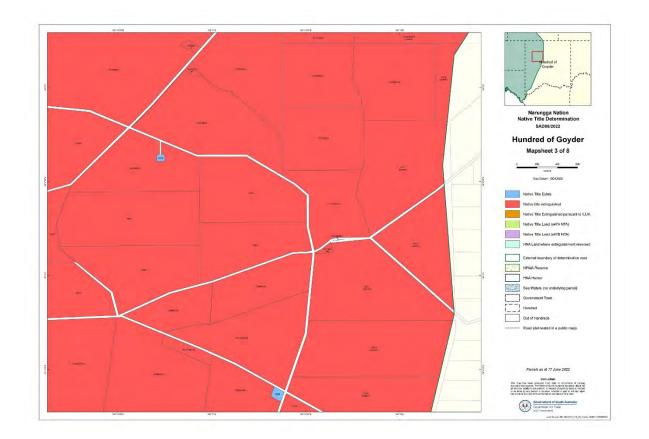


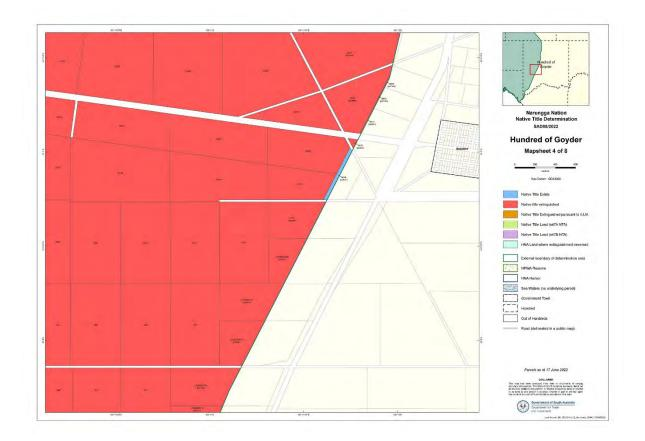






NNTR attachment: SCD2023/002 Schedule 2 - Part B, Maps depicting Native Title Land (Part 1 of 3) Page 60 of 99, A4, 14/03/2022





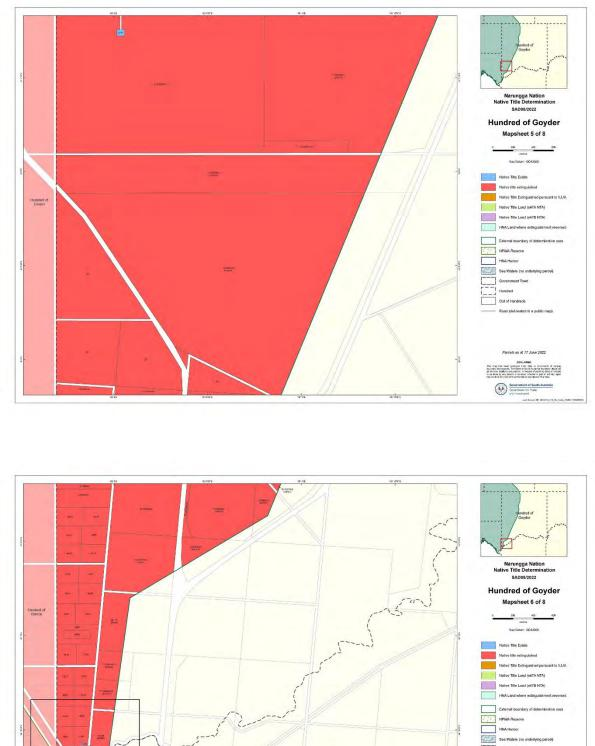
NNTR attachment: SCD2023/002 Schedule 2 - Part B, Maps depicting Native Title Land (Part 1 of 3) Page 61 of 99, A4, 14/03/2022

S

Port

0

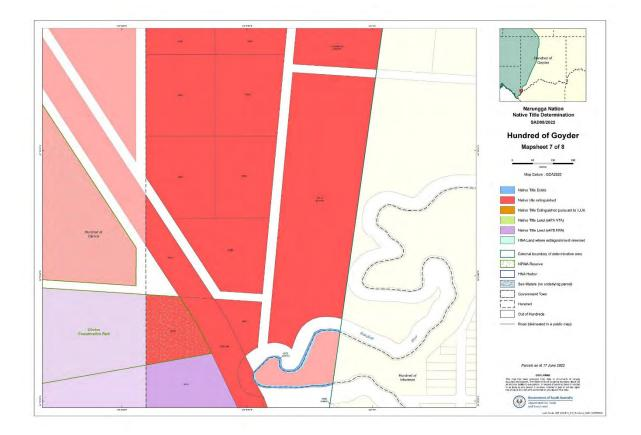
indro Mag

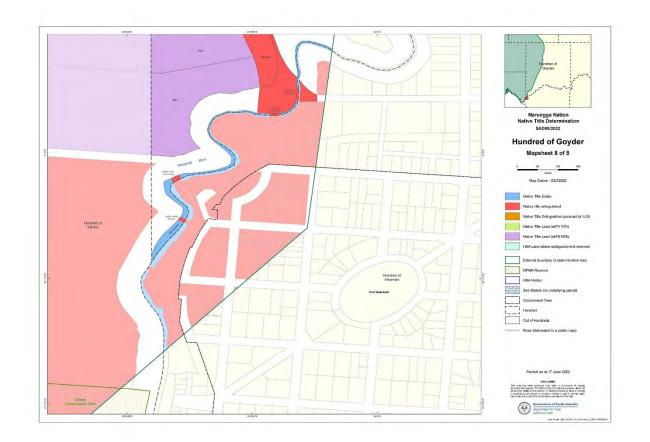




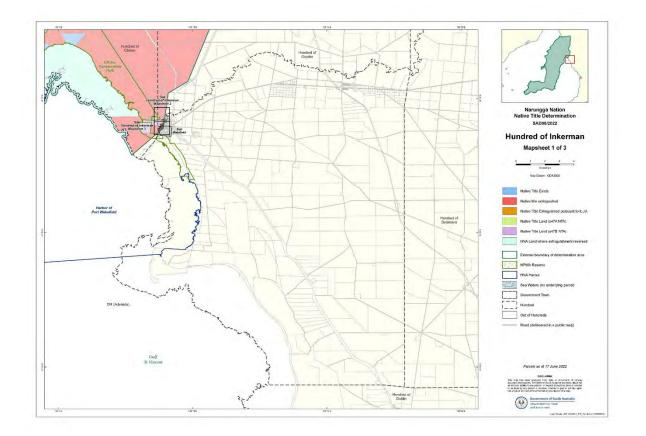
Government of South Australia Recamment for Trade and Incentment

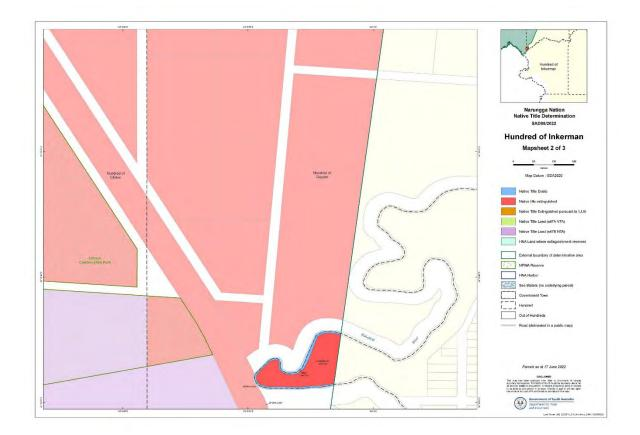
NNTR attachment: SCD2023/002 Schedule 2 - Part B, Maps depicting Native Title Land (Part 1 of 3) Page 62 of 99, A4, 14/03/2022

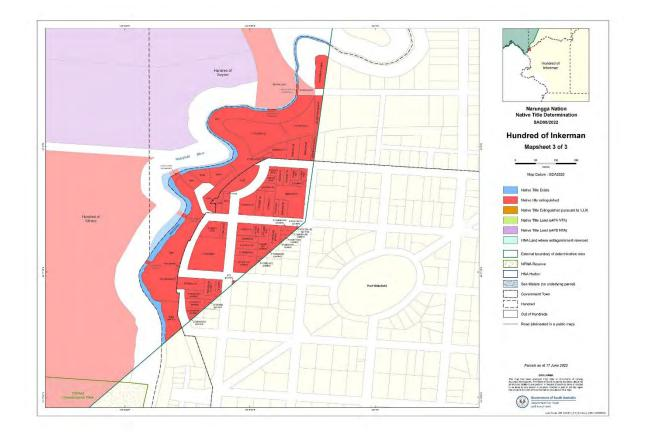




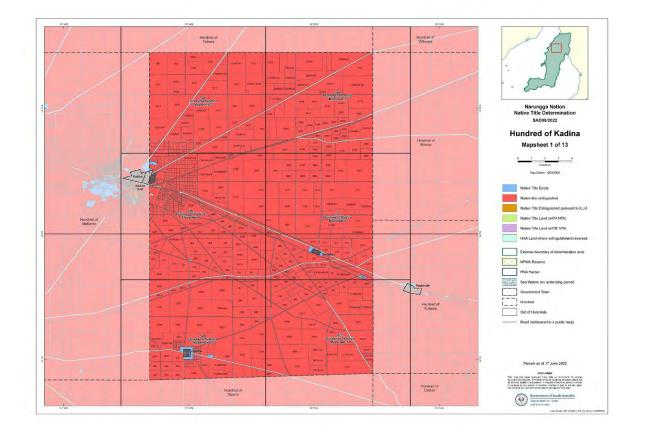
NNTR attachment: SCD2023/002 Schedule 2 - Part B, Maps depicting Native Title Land (Part 1 of 3) Page 63 of 99, A4, 14/03/2022

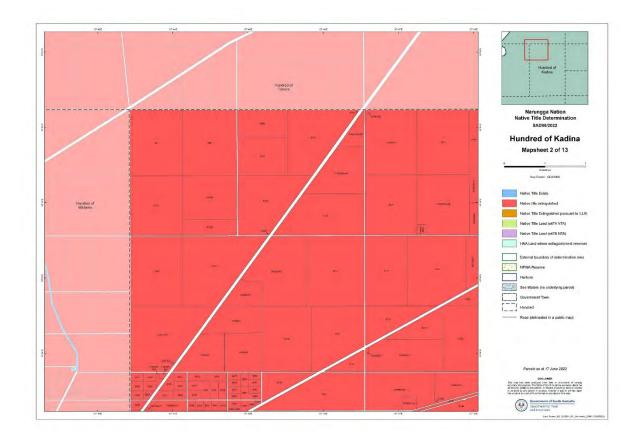




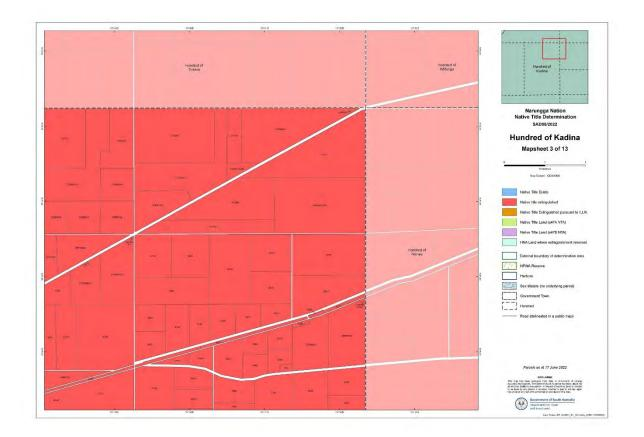


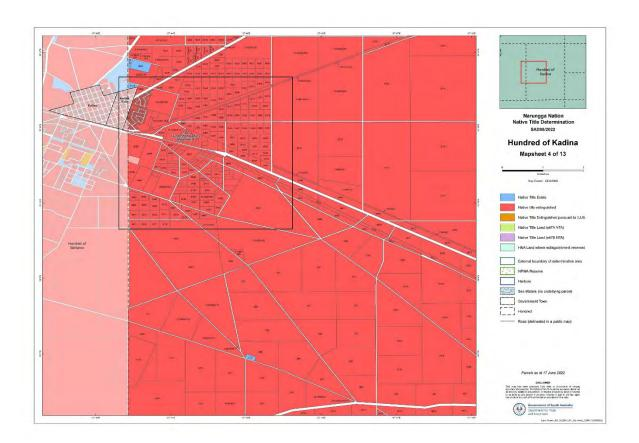
NNTR attachment: SCD2023/002 Schedule 2 - Part B, Maps depicting Native Title Land (Part 1 of 3) Page 65 of 99, A4, 14/03/2022

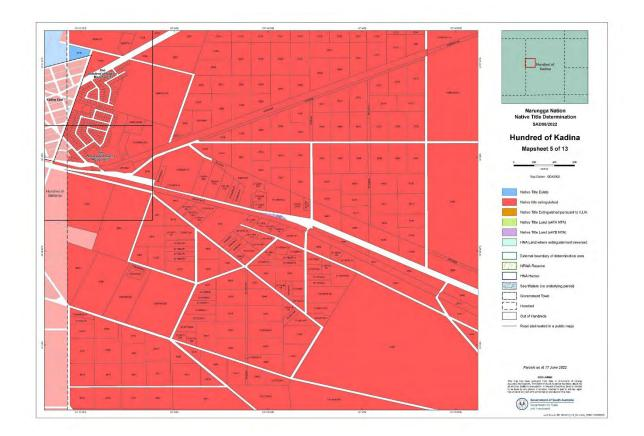


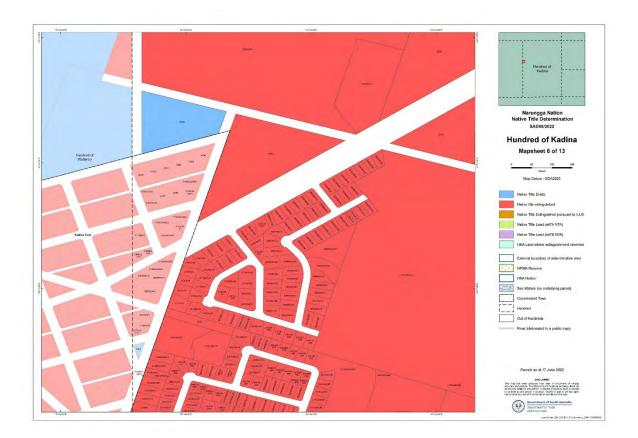


NNTR attachment: SCD2023/002 Schedule 2 - Part B, Maps depicting Native Title Land (Part 1 of 3) Page 66 of 99, A4, 14/03/2022



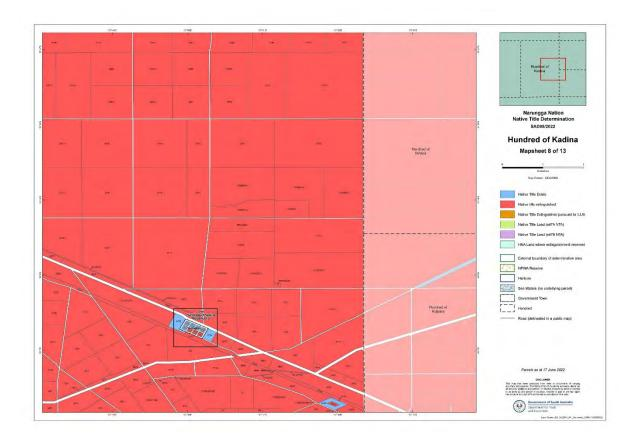




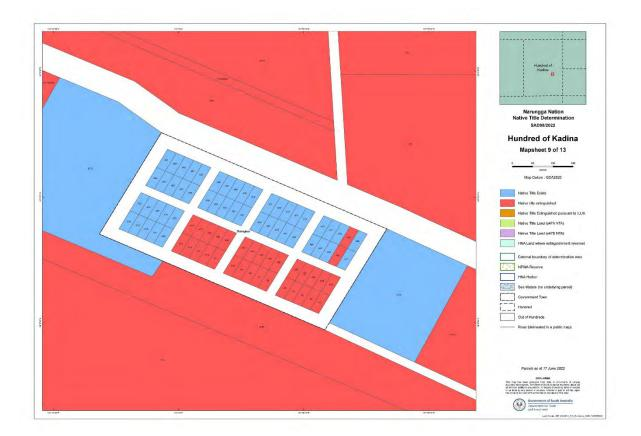


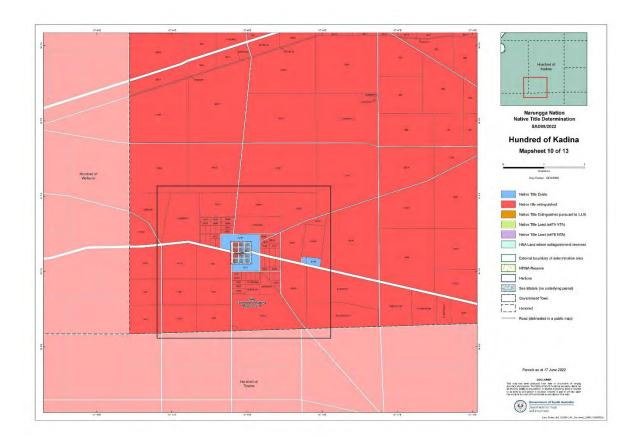
NNTR attachment: SCD2023/002 Schedule 2 - Part B, Maps depicting Native Title Land (Part 1 of 3) Page 68 of 99, A4, 14/03/2022



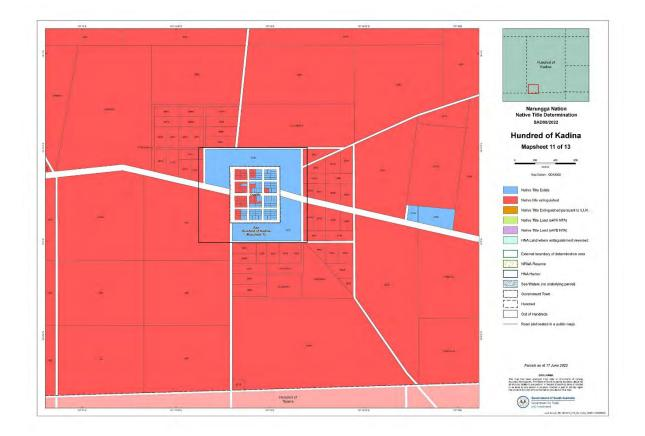


NNTR attachment: SCD2023/002 Schedule 2 - Part B, Maps depicting Native Title Land (Part 1 of 3) Page 69 of 99, A4, 14/03/2022



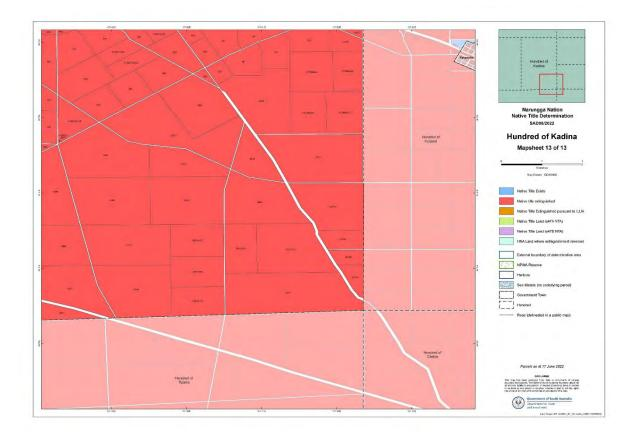


NNTR attachment: SCD2023/002 Schedule 2 - Part B, Maps depicting Native Title Land (Part 1 of 3) Page 70 of 99, A4, 14/03/2022

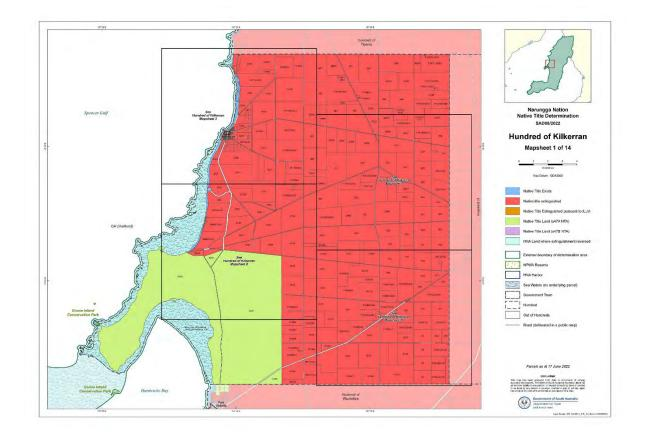


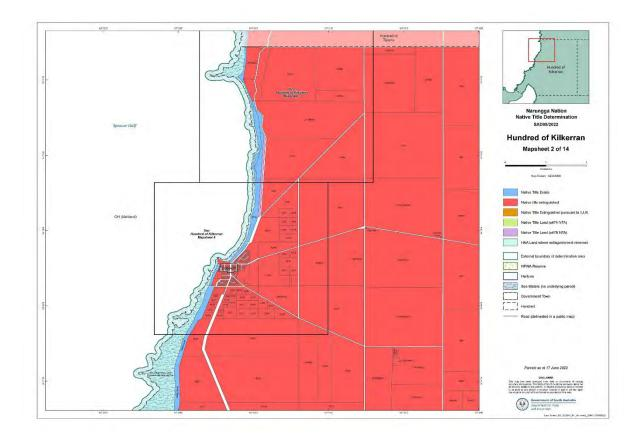


NNTR attachment: SCD2023/002 Schedule 2 - Part B, Maps depicting Native Title Land (Part 1 of 3) Page 71 of 99, A4, 14/03/2022

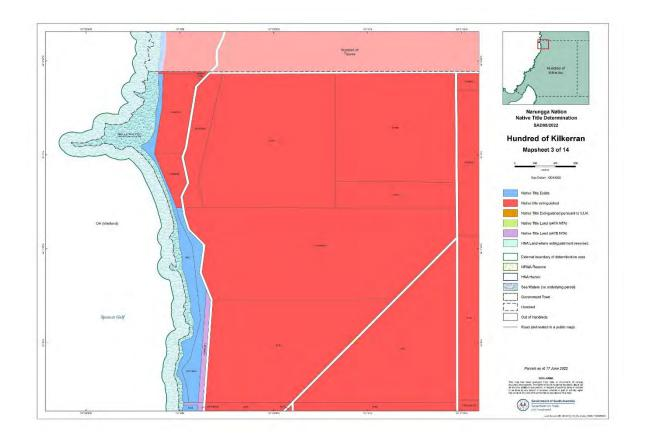


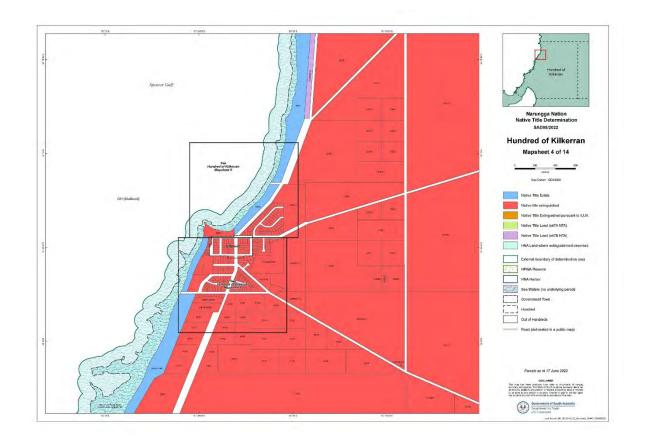
NNTR attachment: SCD2023/002 Schedule 2 - Part B, Maps depicting Native Title Land (Part 1 of 3) Page 72 of 99, A4, 14/03/2022



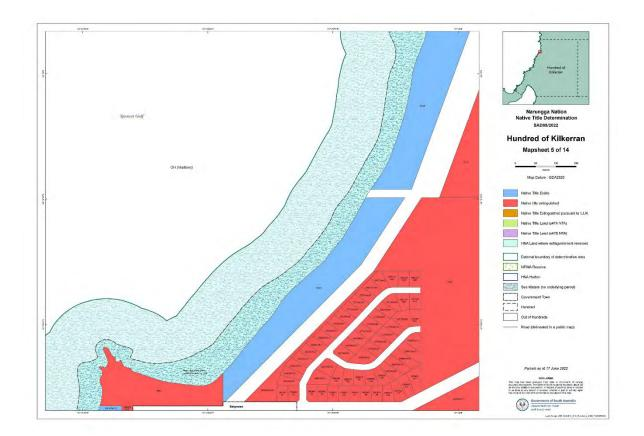


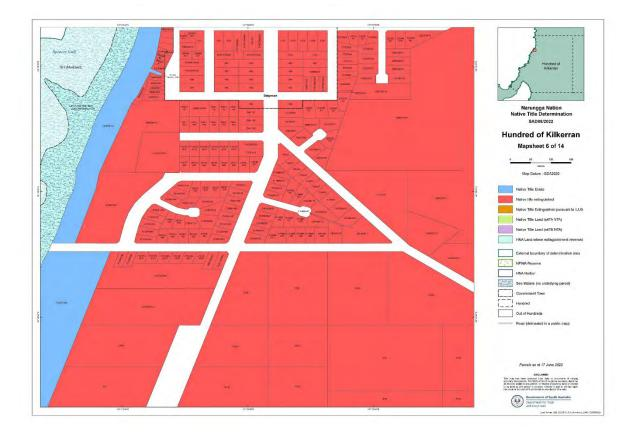
NNTR attachment: SCD2023/002 Schedule 2 - Part B, Maps depicting Native Title Land (Part 1 of 3) Page 73 of 99, A4, 14/03/2022

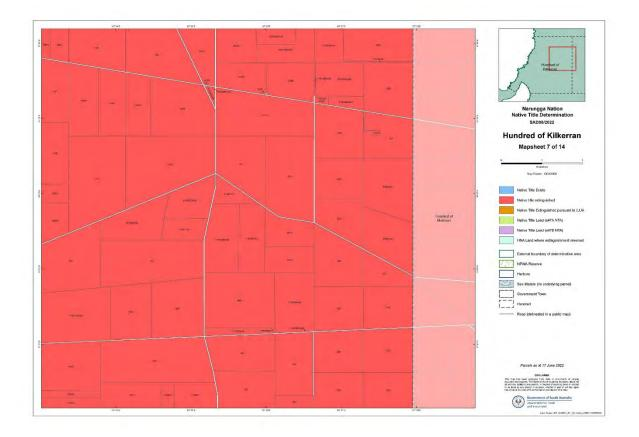


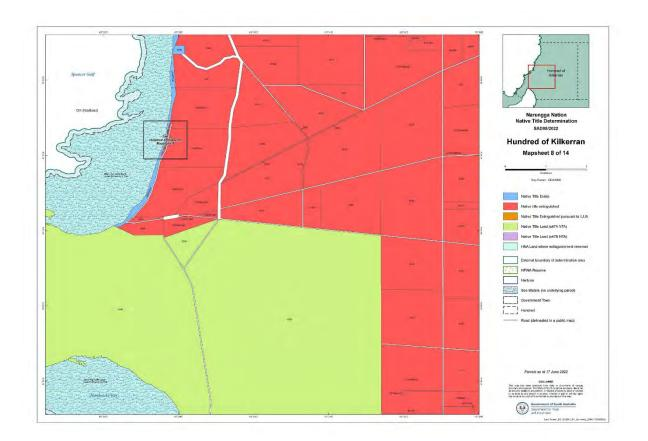


NNTR attachment: SCD2023/002 Schedule 2 - Part B, Maps depicting Native Title Land (Part 1 of 3) Page 74 of 99, A4, 14/03/2022

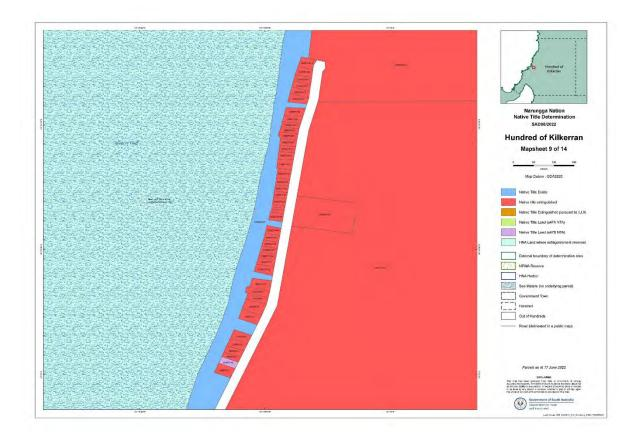


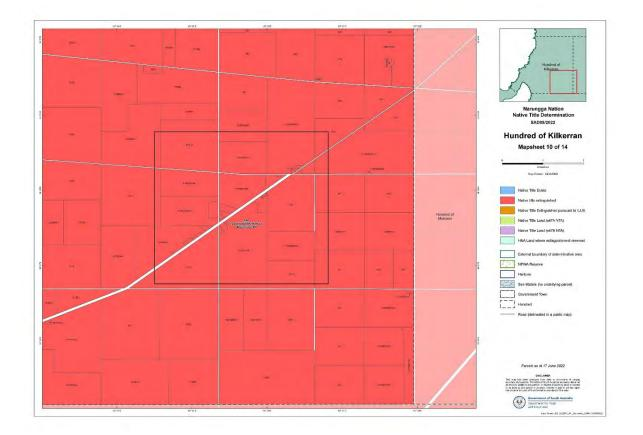


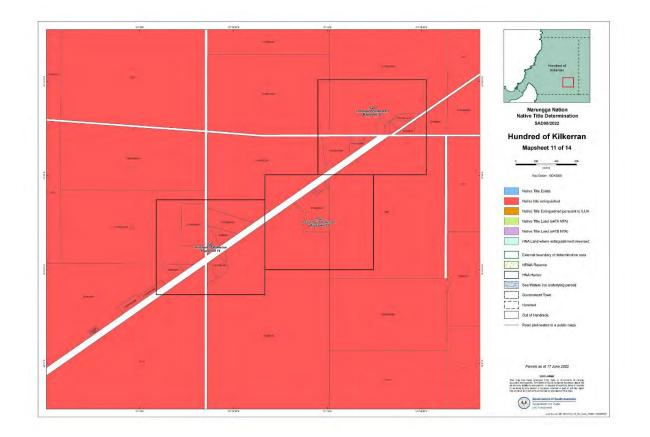


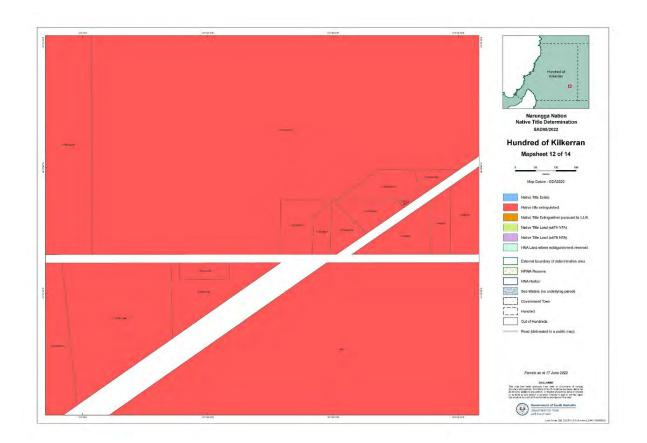


NNTR attachment: SCD2023/002 Schedule 2 - Part B, Maps depicting Native Title Land (Part 1 of 3) Page 76 of 99, A4, 14/03/2022

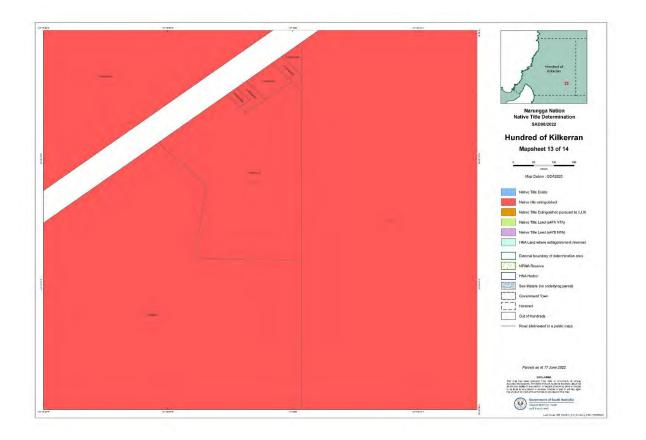


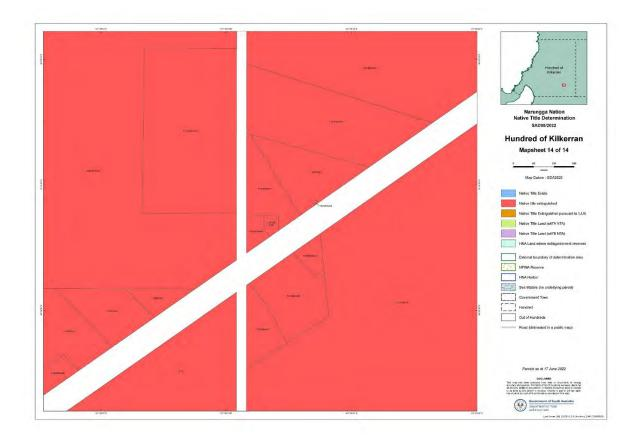




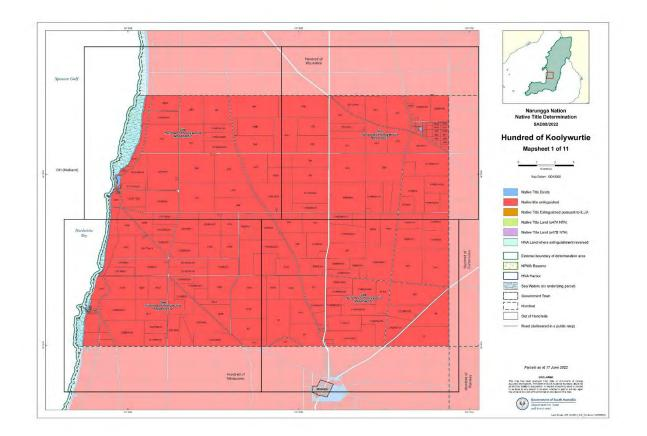


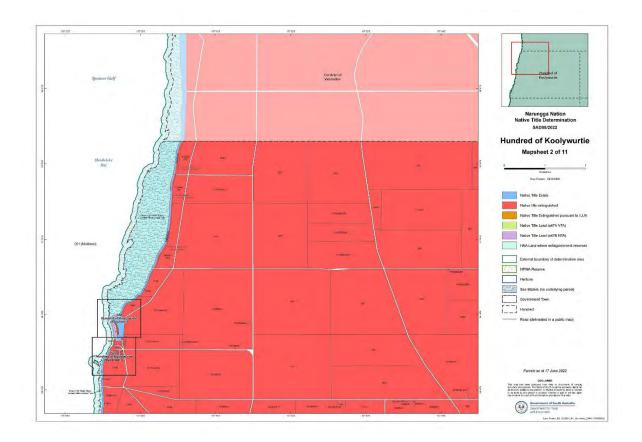
NNTR attachment: SCD2023/002 Schedule 2 - Part B, Maps depicting Native Title Land (Part 1 of 3) Page 78 of 99, A4, 14/03/2022



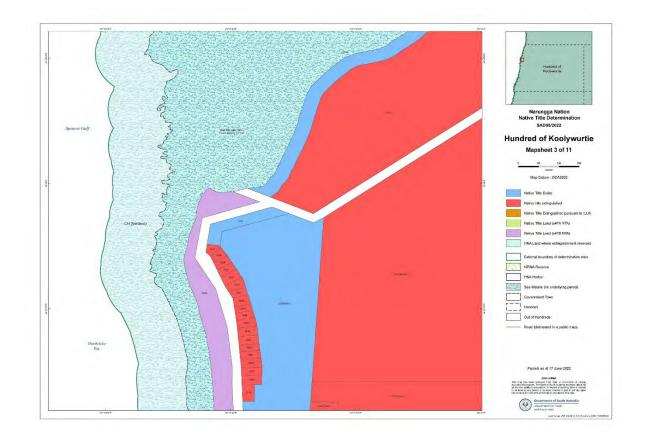


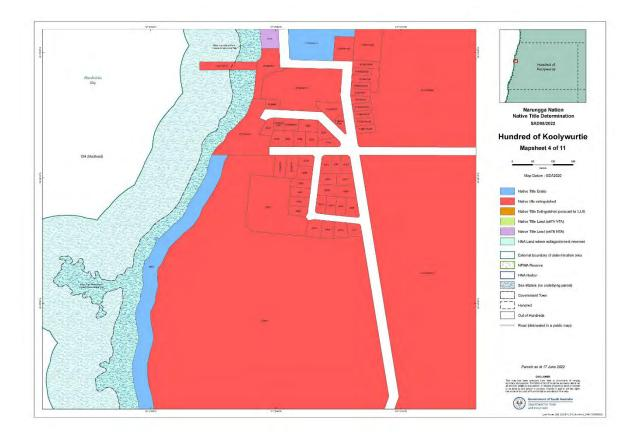
NNTR attachment: SCD2023/002 Schedule 2 - Part B, Maps depicting Native Title Land (Part 1 of 3) Page 79 of 99, A4, 14/03/2022



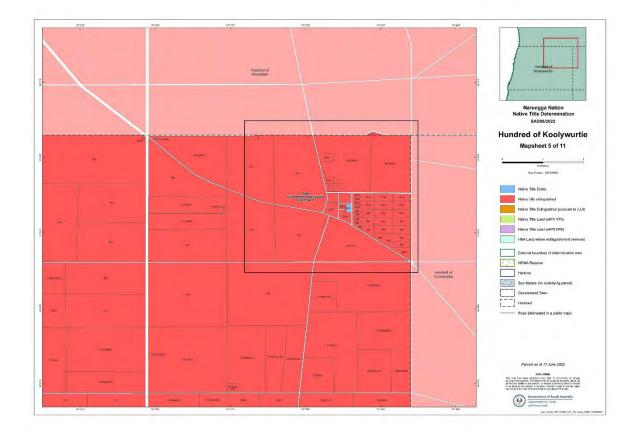


NNTR attachment: SCD2023/002 Schedule 2 - Part B, Maps depicting Native Title Land (Part 1 of 3) Page 80 of 99, A4, 14/03/2022





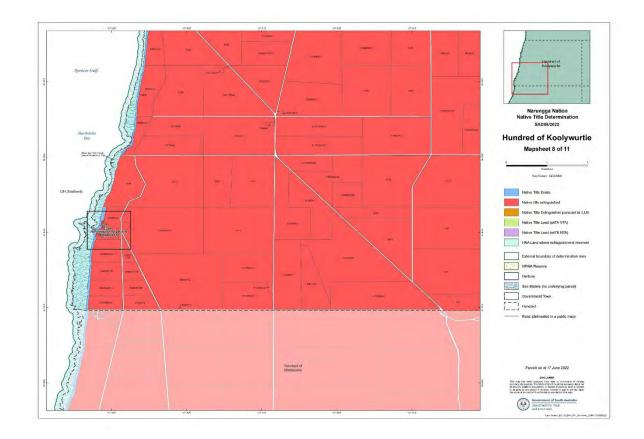
NNTR attachment: SCD2023/002 Schedule 2 - Part B, Maps depicting Native Title Land (Part 1 of 3) Page 81 of 99, A4, 14/03/2022





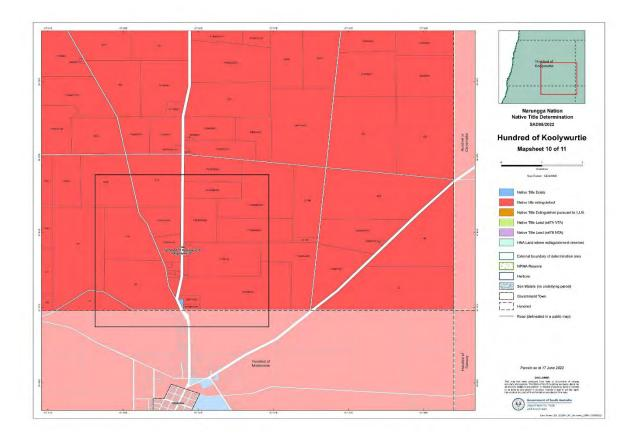
NNTR attachment: SCD2023/002 Schedule 2 - Part B, Maps depicting Native Title Land (Part 1 of 3) Page 82 of 99, A4, 14/03/2022



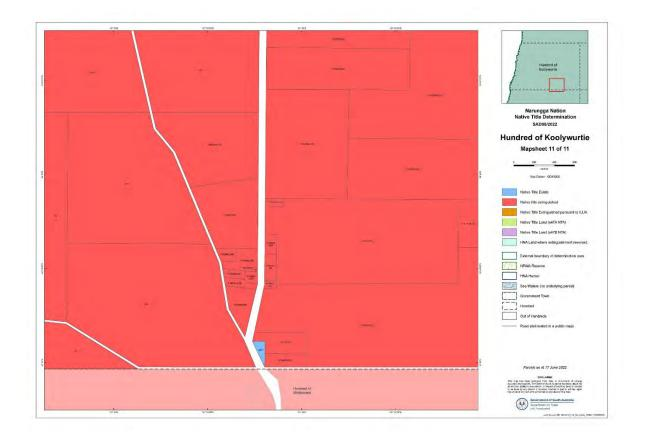


NNTR attachment: SCD2023/002 Schedule 2 - Part B, Maps depicting Native Title Land (Part 1 of 3) Page 83 of 99, A4, 14/03/2022

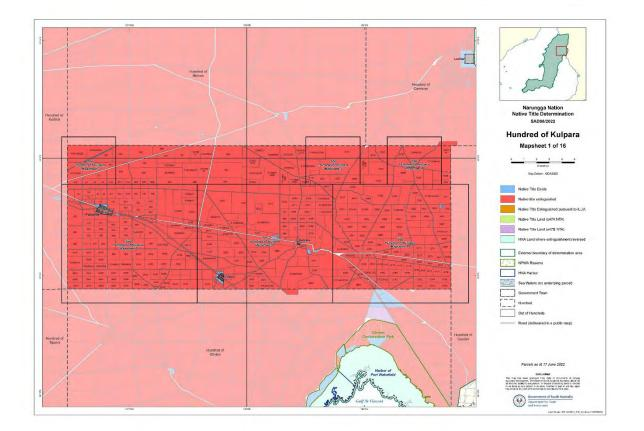


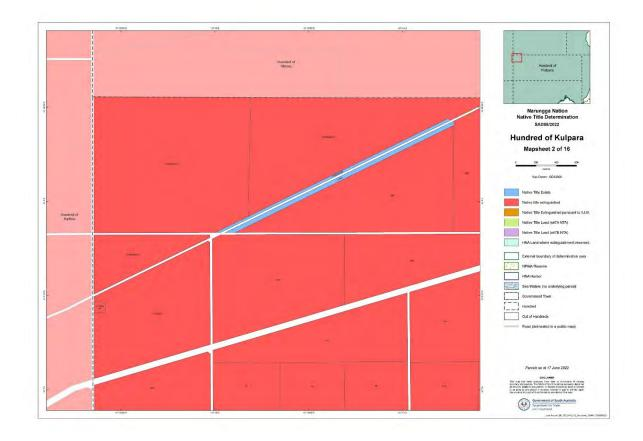


NNTR attachment: SCD2023/002 Schedule 2 - Part B, Maps depicting Native Title Land (Part 1 of 3) Page 84 of 99, A4, 14/03/2022

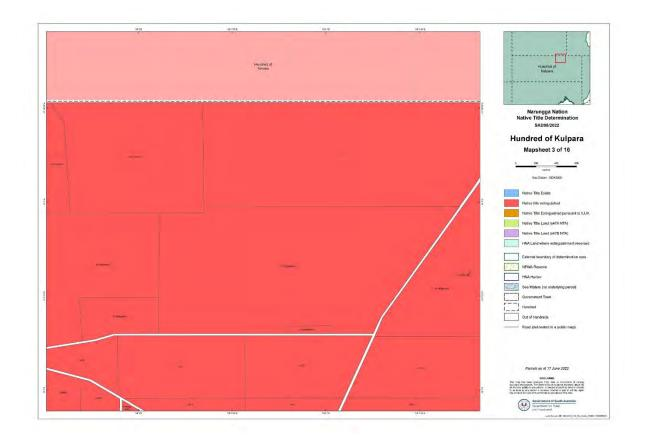


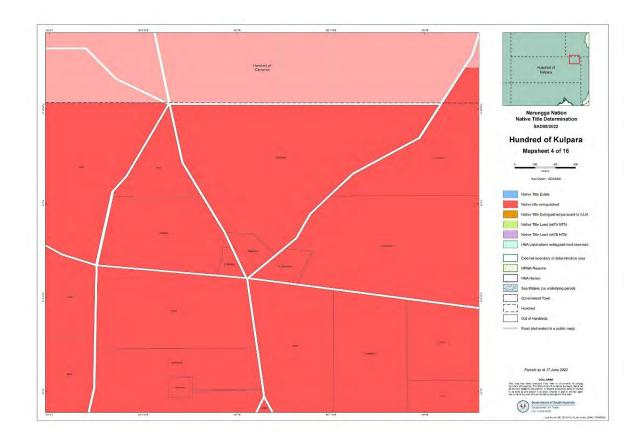
NNTR attachment: SCD2023/002 Schedule 2 - Part B, Maps depicting Native Title Land (Part 1 of 3) Page 85 of 99, A4, 14/03/2022

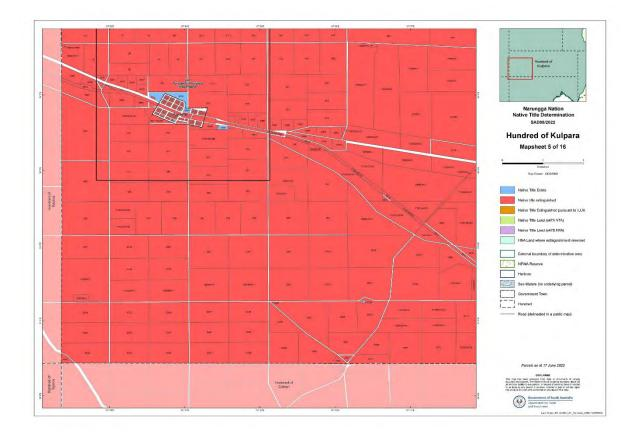




NNTR attachment: SCD2023/002 Schedule 2 - Part B, Maps depicting Native Title Land (Part 1 of 3) Page 86 of 99, A4, 14/03/2022

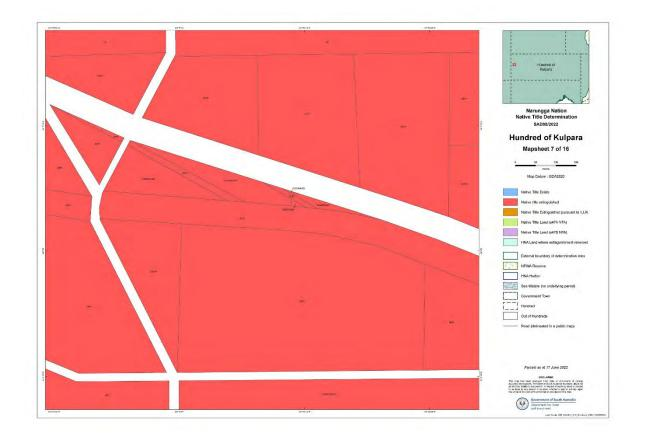








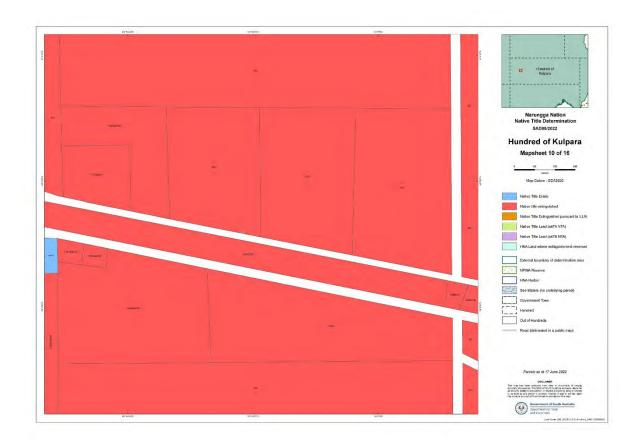
NNTR attachment: SCD2023/002 Schedule 2 - Part B, Maps depicting Native Title Land (Part 1 of 3) Page 88 of 99, A4, 14/03/2022



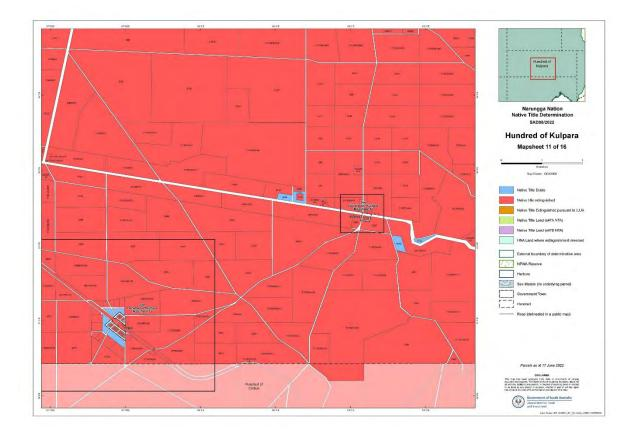


NNTR attachment: SCD2023/002 Schedule 2 - Part B, Maps depicting Native Title Land (Part 1 of 3) Page 89 of 99, A4, 14/03/2022





NNTR attachment: SCD2023/002 Schedule 2 - Part B, Maps depicting Native Title Land (Part 1 of 3) Page 90 of 99, A4, 14/03/2022



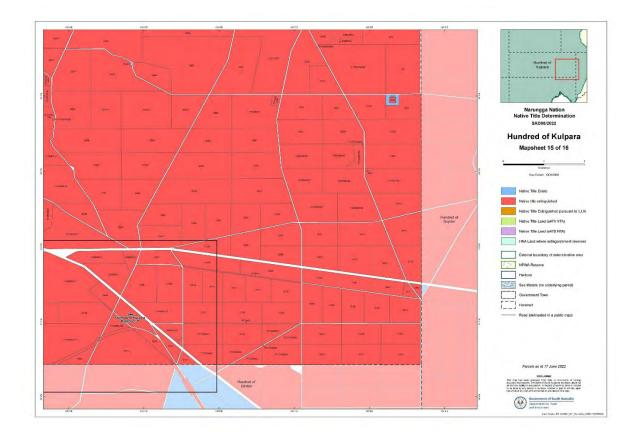


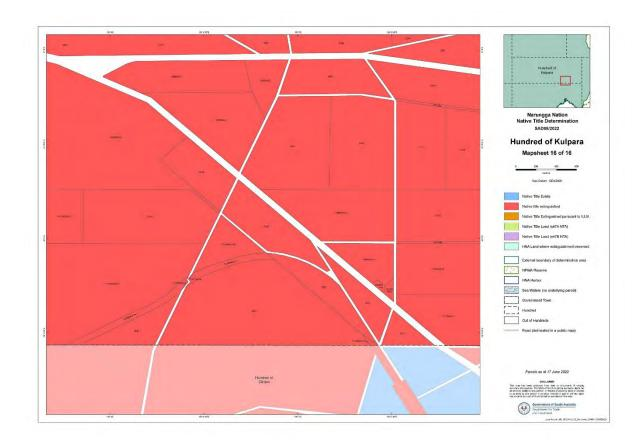
NNTR attachment: SCD2023/002 Schedule 2 - Part B, Maps depicting Native Title Land (Part 1 of 3) Page 91 of 99, A4, 14/03/2022



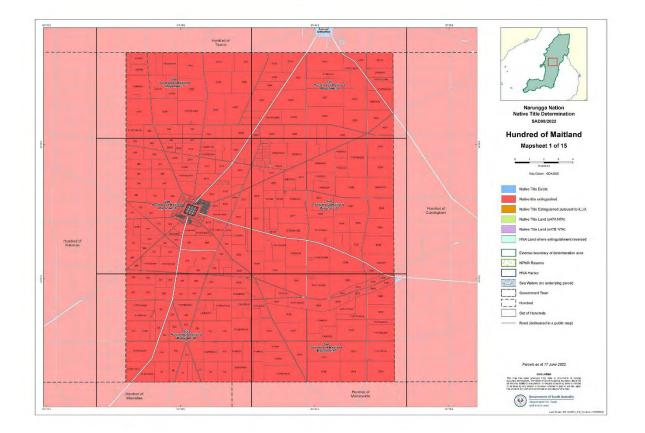


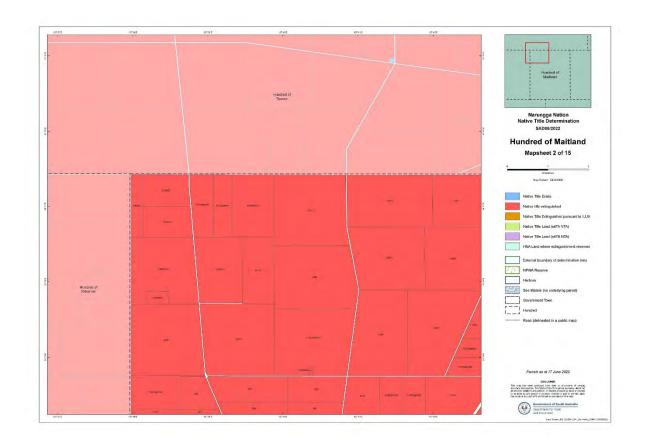
NNTR attachment: SCD2023/002 Schedule 2 - Part B, Maps depicting Native Title Land (Part 1 of 3) Page 92 of 99, A4, 14/03/2022

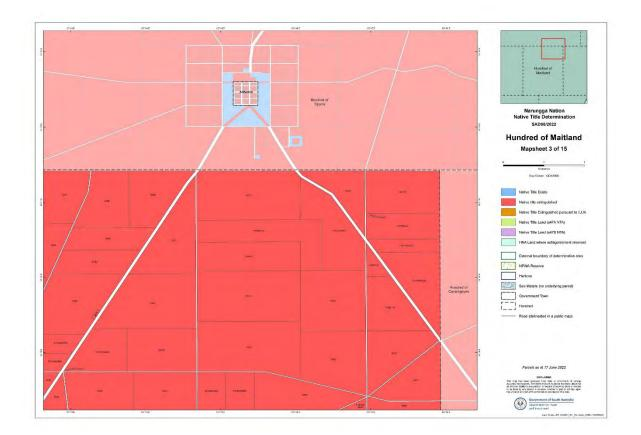


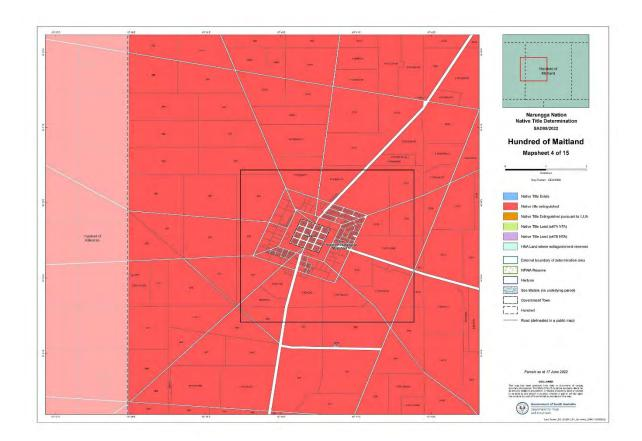


NNTR attachment: SCD2023/002 Schedule 2 - Part B, Maps depicting Native Title Land (Part 1 of 3) Page 93 of 99, A4, 14/03/2022

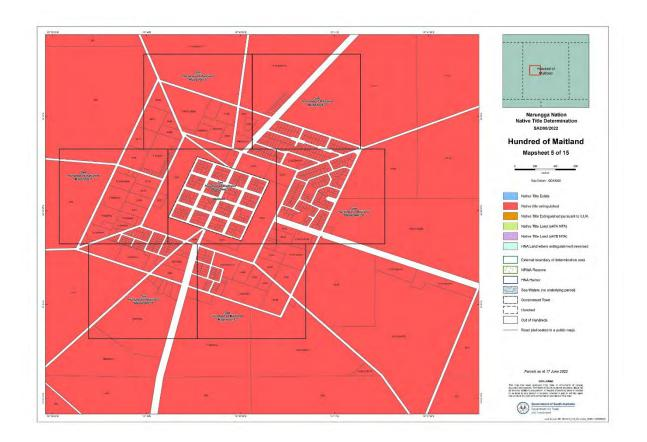






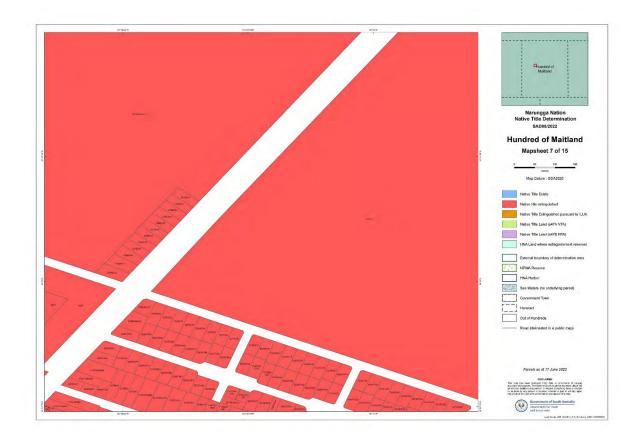


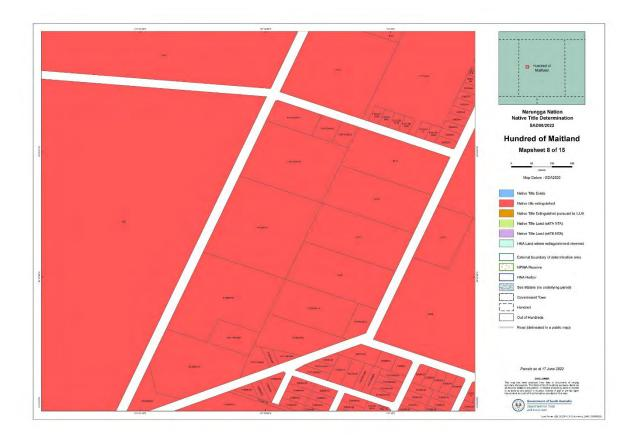
NNTR attachment: SCD2023/002 Schedule 2 - Part B, Maps depicting Native Title Land (Part 1 of 3) Page 95 of 99, A4, 14/03/2022



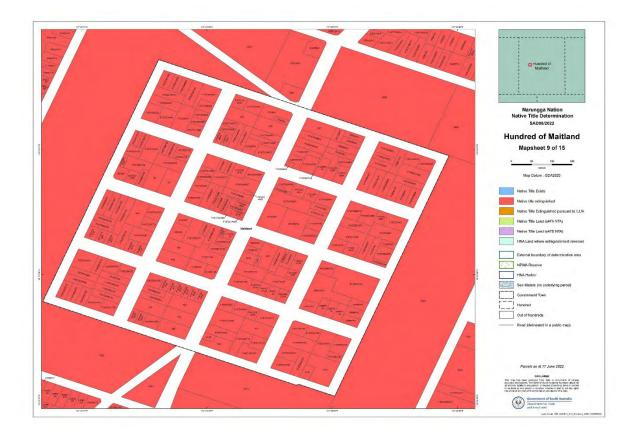


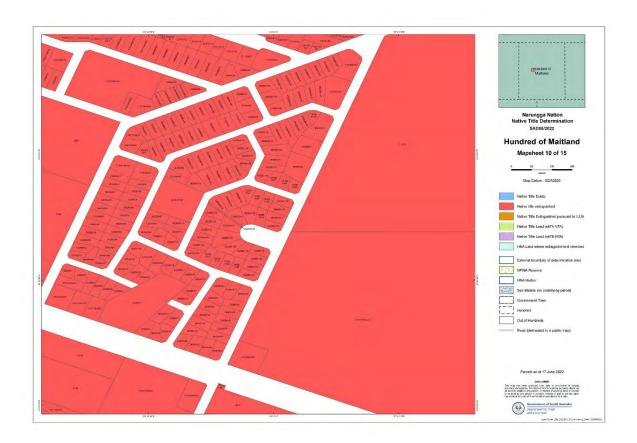
NNTR attachment: SCD2023/002 Schedule 2 - Part B, Maps depicting Native Title Land (Part 1 of 3) Page 96 of 99, A4, 14/03/2022





NNTR attachment: SCD2023/002 Schedule 2 - Part B, Maps depicting Native Title Land (Part 1 of 3) Page 97 of 99, A4, 14/03/2022





NNTR attachment: SCD2023/002 Schedule 2 - Part B, Maps depicting Native Title Land (Part 1 of 3) Page 98 of 99, A4, 14/03/2022

